

Lam Environmental Services Limited

SERVICE CONTRACT NO: EDO/01/2017

ENVIRONMENTAL TEAM FOR DEVELOPMENT OF ANDERSON ROAD QUARRY SITE -ROAD IMPROVEMENT WORKS

UNDER ENVIRONMENTAL PERMIT NO. EP-513/2016

MONTHLY ENVIRONMENTAL MONITORING & AUDIT REPORT

APRIL 2019

CLIENTS:

Civil Engineering and Development Department

PREPARED BY:

Lam Environmental Services Limited

11/F Centre Point 181-185 Gloucester Road, Wanchai, H.K.

Telephone: (852) 2882-3939 Facsimile: (852) 2882-3331 E-mail: <u>info@lamenviro.com</u> Website: <u>http://www.lamenviro.com</u>

CERTIFIED BY:

Sam Lam Environmental Team Leader

DATE:

10 May 2019



Civil Engineering and Development Department	Your reference:	
New Territories East Development Office		
Suite 1213 Chinachem Golden Plaza	Our reference:	HKCEDD12/50/105737
77 Mody Road		
Tsim Sha Tsui East	Date:	10 May 2019
Kowloon		5

Attention: Mr Leung Siu Kau, Kelvin

BY POST

Dear Sirs

Agreement No. EDO/04/2017 Independent Environmental Checker (IEC) for Development of Anderson Road Quarry Site – Road Improvement Works Monthly Environmental Monitoring & Audit Report (April 2019)

We refer to the email on 8 May 2019 from Environmental Team, Lam Environmental Services Limited attaching a Monthly Environmental Monitoring and Audit Report (April 2019) for the captioned project.

We have no further comment and hereby verify the abovementioned Monthly Environmental Monitoring and Audit Report (April 2019) in accordance with Clause 3.4 of the Environmental Permit no. EP-513/2016.

Should you have any queries, please do not hesitate to contact the undersigned or our Ms Angie Chan on 2618 2831.

Yours faithfully ANEWR CONSULTING LIMITED

Independent Environmental Checker

LYMA/CWA/lhmh

AECOM head office – Mr Ivan Tsang (email: ivan.tsang@aecom.com)
 AECOM – Mr Brad C W Chan (email: c3-srec4@arqaecom.com)
 Lam Environmental Services Limited – Mr Sam Lam (email: kclam@lamenviro.com)





TABLE OF CONTENTS

1	INTE	RODUCTION	6
	1.1 1.2	Scope of the Report Structure of the Report	
2	PRO	JECT BACKGROUND	8
	2.1 2.2 2.3 2.4	Background Scope of the Project and Site Description Project Organization and Contact Personnel Construction Activities	8 8
3	STA	FUS OF REGULATORY COMPLIANCE	. 11
	3.1 3.2	Status of Environmental Licensing and Permitting under the Project Status of Submission under the EP-513/2016	
4	MONITO	ORING REQUIREMENTS	. 14
	4.1 4.2 4.3	Noise Monitoring Air Monitoring Water Quality Monitoring	. 16
5.	MONITO	ORING RESULTS	. 23
	5.1 5.2 5.3 5.4	Noise Monitoring Results Air Monitoring Results Water Quality Monitoring Results Waste Management	. 23 . 23
6.	COMPL	IANCE AUDIT	. 26
	6.1 6.2 6.3 6.4 6.5	Noise Monitoring Air Quality Monitoring Water Quality Monitoring Review of the Reasons for and the Implications of Non-compliance . Summary of action taken in the event of and follow-up on non-compliance	. 26 . 26 . 26
7.	ENVIRO	NMENTAL SITE AUDIT	. 27
8.	COMPL	AINTS, NOTIFICATION OF SUMMONS AND PROSECUTION	. 28
9.	CONCLU	USION	. 29



LIST OF TABLES

- Table 2.1
 Schedule 2 Designated Projects under this Project
- Table 2.2Contact Details of Key Personnel
- Table 3.1
 Summary of the current status on licences and/or permits on environmental protection pertinent to the Project
- Table 3.2Summary of submission status under EP-513/2016
- Table 4.1
 Noise Monitoring Station
- Table 4.2Noise Monitoring Equipment
- Table 4.3 Action and Limit Level for Noise Monitoring
- Table 4.4 Air Monitoring Station
- Table 4.5
 Air Quality Monitoring Equipment
- Table 4.6
 Action and Limit Level for Air Quality Monitoring
- Table 4.7 Marine Water Quality Stations for Water Quality Monitoring
- Table 4.8
 Water Quality Monitoring Equipment
- Table 4.9 Action and Limit Level for Water Quality Monitoring
- Table 5.1
 Summary of Quantities of Inert C&D Materials
- Table 5.2 Summary of Quantities of C&D Wastes
- Table 7.1 Summary of Environmental Inspections
- Table 7.2
 Summary of Lanscape Inspections
- Table 8.1
 Cumulative Statistics on Complaints
- Table 8.2
 Cumulative Statistics on Successful Prosecutions
- Table 9.1Construction Activities and Recommended Mitigation Measures in Coming
Reporting 2 Months

LIST OF FIGURES

- Figure 2.1 Project Layout
- Figure 2.2 Project Organization Chart
- Figure 4.1 Locations of Noise Monitoring Station (for Road Improvement Work 1 & 2)
- Figure 4.2 Locations of Noise Monitoring Station (for Road Improvement Work 3)
- Figure 4.3 Locations of Air Quality Monitoring Station (for Road Improvement Work 1 & 2)
- Figure 4.4 Locations of Air Quality Monitoring Station (for Road Improvement Work 3)
- Figure 4.5 Locations of Water Quality Monitoring Station (for Road Improvement Work 1 & 2)

Figure 4.6 Locations of Water Quality Monitoring Station (for Road Improvement Work 3)

LIST OF APPENDICES

Appendix 3.1	Environmental Mitigation Implementation Schedule
Appendix 4.1	Action and Limit Level
Appendix 4.2	Copies of Calibration Certificates
Appendix 4.3	Wind data extracted from HKO Automatic Weather Station
Appendix 5.1	Monitoring Schedule for Reporting Month
Appendix 5.2	Noise Monitoring Results and Graphical Presentations
Appendix 5.3	Air Quality Monitoring Results and Graphical Presentations
Appendix 5.4	Water Quality Monitoring Results and Graphical Presentations
Appendix 5.5	Monthly Summary Waste Flow Table
Appendix 6.1	Event and Action Plans
Appendix 6.2	Summary for Notification of Exceedance
Appendix 8.1	Complaint Log
Appendix 9.1	Construction Programme of Individual Contracts



EXECUTIVE SUMMARY

- i. This is the Environmental Monitoring and Audit (EM&A) Monthly Report April 2019 of Development of Anderson Road Quarry Site – Road Improvement Works under Environmental Permit no. EP-513/2016 (Hereafter as "the Project"). The construction works of the Project was commenced on 2 November 2018 and the tentative completion date is end of 2023. This is the 6th EM&A report presenting the environmental monitoring findings and information recorded during the period of 1 April 2019 to 30 April 2019. The cut-off date of reporting is at the end of each reporting month.
- ii. In the reporting month, the principal work activities conducted are as follow:

Works in Road Improvement Works 1 (RIW1)

- Chain Linked Fence Erection;
- Tree felling works;
- TTA setup for piling platform;

Works in Road Improvement Works 2 (RIW2)

- Site clearance at Portion B
- Haul road for soil nail construction;
- Install water barriers and erect chain linked fence;
- Remove works of central median along Clear Water Bay Road of Traffic Sign diversion;

Works in Road Improvement Works 3 (RIW3)

- Tree felling works at slope D1 and slope D3;
- Modification works to junction of Lin Tak Road and Sau Mau Ping Road for construction of temporary safety fence;
- Construction of temporary safety fence;
- Form the temporary access road to facilitate the rock cutting works at Slope D3;
- Form the haul road to implement the ELS works for Retaining Wall RWD2 at Slope D2;
- Construction of ELS works for construction of Retaining Wall RWD2 at Slope D2;
- Removal of dangerous tree under complaint at Lin Tak Road

Air Quality Monitoring

- iii. 1-hour Total Suspended Particulates (TSP) monitoring was conducted at eight monitoring stations. The sampling frequency is 3 times in every 6 days in the reporting month.
- iv. No action or limit level exceedance was recorded in the reporting period.

Noise Monitoring

v. Noise monitoring was conducted at five noise monitoring stations once per week in the reporting month.



vi. No action or limit level exceedance was recorded in the reporting period.

Water Quality Monitoring

- vii. Water monitoring was conducted at four monitoring stations three days per week in the reporting month.
- viii. No water can be collected at Station E on 1, 3, 6, 8, 10, and 12 April 2019 as the station was dried out during the monitoring scheduled in the reporting month.
- ix. One (1) suspend solid limit level exceedances were recorded at Station F on 12 April 2019. After investigation, the exceedances were concluded as non-project related.

One (1) turbidity limit level exceedances were recorded at Station F on 12 April 2019. After investigation, the exceedances were concluded as non-project related.

Site Inspections and Audit

x. The Environmental Team (ET) conducted weekly site inspections for the Contract on 4, 11, 16 and 25 April 2019. IEC attended the joint site inspection on 16 April 2019. No non-compliance was found during the site inspection while reminders on environmental measures were recommended.

Complaints, Notifications of Summons and Successful Prosecutions

xi. No environmental complaint was received in the reporting period.

Reporting Changes

xii. There are no particular reporting changes.

Future Key Issues

xiii. In coming reporting 2 months, the scheduled construction activities and the recommended mitigation measures are listed as follows:

Key Construction Works	Recommended Mitigation Measures	
• Arrangement for TTA Trial run at Slip	Dust control during dust generating works;	
Road 2 (RIW1);	• Implementation of proper noise pollution control;	
• Piling Platform Construction (RIW1);	and	
• Pull-out test for soil nail construction	• Provision of protection to ensure no runoff out of	
(RIW2);	site area or direct discharge into public drainage	



Ke	y Construction Works	Recommended Mitigation Measures
•	Remove existing central median on	system.
	Clear Water Bay Road (RIW2)	
•	Construct site access at Slope D1, D2	
	and D3;	
•	Haul construction for Slope D1 and D3;	
•	Erect safety fencing of Slope D3.	



1 Introduction

1.1 Scope of the Report

- 1.1.1. Lam Environmental Services Limited (LES) has been appointed to work as the Environmental Team (ET) under Environmental Permit (EP) no. EP-513/2016 to implement the Environmental Monitoring and Audit (EM&A) programme as stipulated in the EM&A Manual of the approved Environmental Impact Assessment (EIA) Report for Development of Anderson Road Quarry site - Road Improvement Works (Register No.: AEIAR-195/2016).
- 1.1.2. In accordance with Clause 3.4 stated in EP-513/2016, four hard copy and one electronic copy of the monthly EM&A Report shall be submitted to the Director within 2 weeks after the end of each reporting month throughout the entire construction period.
- 1.1.3. In accordance with Section 11.3.1 of the Project EM&A Manual, the first Monthly EM&A Report should be prepared and submitted to EPD within a month after the major construction works commences with the subsequently Monthly EM&A Reports due in 10 works day of the end of each reporting month.

1.2 Structure of the Report

- **Section 1** *Introduction* details the scope and structure of the report.
- Section 2 *Project Background* summarizes background and scope of the project, site description, project organization and contact details of key personnel during the reporting period.
- Section 3 Status of Regulatory Compliance summarizes the status of valid Environmental Permits / Licenses during the reporting period.
- Section 4 *Monitoring Requirements* summarizes all monitoring parameters, monitoring methodology and equipment, monitoring locations, monitoring frequency, criteria and respective event and action plan and monitoring programmes.
- Section 5 *Monitoring Results* summarizes the monitoring results obtained in the reporting period.
- Section 6 Compliance Audit summarizes the auditing of monitoring results, all exceedances environmental parameters.



- Section 7 Environmental Site Audit summarizes the findings of weekly site inspections undertaken within the reporting period, with a review of any relevant follow-up actions within the reporting period.
- Section 8 Complaints, Notification of summons and Prosecution summarizes the cumulative statistics on complaints, notification of summons and prosecution
- Section 9 Conclusion



2 Project Background

2.1 Background

- 2.1.1. The Development of Anderson Road Quarry (ARQ) Site is to provide land and the associated infrastructures for the proposed land uses at the existing ARQ site at the north-eastern of East Kowloon.
- 2.1.2. In addition to the site formation and infrastructure works within the ARQ site, a new bus-to-bus interchange (BBI) at the toll plaza of Tseung Kwan O Tunnel and a series of associated off-site road improvement works and pedestrian connectivity facilities are also proposed to mitigate the potential cumulative traffic impact arising from the proposed ARQ development.
- 2.1.3. The Project under Environmental Permit (EP) (EP No. EP-513/2016) is for the three associated of-site road improvement works which comprises: (i) improvement of junction of (J/O) Lin Tak Road / Sau Mau Ping Road (RIW3) (ii) widening and improvement of sections of Clear Water Bay Road and On Sau Road (RIW2); and (iii) widening and improvement of sections of New Clear Water Bay Road and Shun Lee Tsuen Road (RIW1). The location of the Project is shown Figure 2.1.

2.2 Scope of the Project and Site Description

2.2.1. The project contains various Schedule 2 Designated Projects (DPs) that, under the EIAO, require EPs to be granted by the DEP before they may be either constructed or operated. *Table 2.1* summarises the DPs under this Project.

Item	Designated Project	EIAO Reference
DP2	A road which is an expressway, trunk road, primary	Schedule 2, Part I, A.1
	distributor road or district distributor road including new	
	roads, and major extensions or improvements to existing	
	road	

 Table 2.1
 Schedule 2 Designated Projects under this Project

2.3 Project Organization and Contact Personnel

2.3.1 Civil Engineering and Development Department is the overall project controllers for the Project. For the construction phase of the Project, Project Engineer, Contractor(s), Environmental Team and Independent Environmental Checker are appointed to manage and control environmental issues.



2.3.2 The proposed project organization and lines of communication with respect to environmental protection works are shown in *Figure 2.2.* Key personnel and contact particulars are summarized in *Table 2.2*:

Party	Role	Post	Name	Contact No.	Contact Fax
AECOM	Engineer's Representative	Senior Resident Engineer	Mr. Brad Chan	5506 0068	2473 3221
Chun Wo – China Metallurgical Group	ration Joint	Site Agent	Mr. Chris Lam	9801 9974	3965 9854
Corporation Joint Venture		Environmental Officer	Miss Tiffany Tsang	5117 9020	
ANewR Consulting Limited	Independent Environmental Checker (IEC)	Independent Environmental Checker (IEC)	Mr. Adi Lee	2618 2836	3007 8648
Lam Environmental Services Limited	Environmental Team (ET)	Environmental Team Leader (ETL)	Mr. Sam Lam	6178 3179	2882 3331

Table 2.2 Contact Details of Key Personnel

2.4 Construction Activities

2.4.1 In the reporting month, the principal work activities conducted are as follow.

Works in Road Improvement Works 1 (RIW1)

- Chain Linked Fence Erection;
- Tree felling works;
- TTA setup for piling platform;

Works in Road Improvement Works 2 (RIW2)

- Site clearance at Portion B
- Haul road for soil nail construction;
- Install water barriers and erect chain linked fence;
- Remove works of central median along Clear Water Bay Road of Traffic Sign diversion;

Works in Road Improvement Works 3 (RIW3)

- Tree felling works at slope D1 and slope D3;
- Modification works to junction of Lin Tak Road and Sau Mau Ping Road for construction of temporary safety fence;
- Construction of temporary safety fence;
- Form the temporary access road to facilitate the rock cutting works at Slope D3;
- Form the haul road to implement the ELS works for Retaining Wall RWD2 at Slope D2;



- Construction of ELS works for construction of Retaining Wall RWD2 at Slope D2;
- Removal of dangerous tree under complaint at Lin Tak Road.
- 2.4.2 In coming reporting 2 months, the scheduled construction activities are listed as follows:
 - Arrangement for TTA Trial run at Slip Road 2 (RIW1);
 - Piling Platform Construction (RIW1);
 - Pull-out test for soil nail construction (RIW2);
 - Remove existing central median on Clear Water Bay Road (RIW2);
 - Construct site access at Slope D1, D2 and D3;
 - Haul construction for Slope D1 and D3;
 - Erect safety fencing of Slope D3.



3 Status of Regulatory Compliance

3.1 Status of Environmental Licensing and Permitting under the Project

3.1.1. A summary of the current status on licences and/or permits on environmental protection pertinent to the Project is shown in *Table 3.1*.

Table 3.1 Summary of the current status on licences and/or permits on environmentalprotection pertinent to the Project

Permits and/or Licences	Permit. No. / Account No.	Valid From	Expiry Date	Status
Notification pursuant to Air Pollution Control (Construction Dust) Regulation	Form NA submitted to	EPD on 29 May 2	018.	
Environmental Permit	EP-513/2016	20 Jul 2016	N/A	Valid
Construction Noise Permit (CNP)	I		1	
CNP for a section of Tseung Kwan O Tunnel Road in Area RIW3 for loading / unloading of construction material or tree felling works	GW-RE0058-19	18 Feb 2019	17 May 2019	Valid
CNP for a section of Sau Mau Ping Road in AreaRIW3 for loading / unloading of construction material	GW-RE0131-19	26 Feb 2019	25 May 2019	Valid
Billing Account for Disposal		1		1
Billing Account for Disposal of Construction Waste	7031075	20 Jul 2018	End of the Project	Valid
Chemical Waste Registration			-	
Registration as a Waste Producer for Sau Mau Ping Road to Lin Tak Road	5213-294-C4239-04	6 Aug 2018	N/A	Valid
Registration as a Waste Producer for Sau Mau Ping Area between Him Tat House and Sau Mau Ping Salt Water Service Reservoir	5213-293-C4239-05	6 Aug 2018	N/A	Valid
Registration as a Waste Producer for New Clear Water Bay Road (Start from 46 Clear Water Bay Road, End at Shun Lee Tsuen Road and San Lee Street	5213-291-C4239-02	13 Aug 2018	N/A	Valid
Registration as a Waste Producer for South Part of Hiu Ming Street Playground	5213-294-C4239-03	6 Aug 2018	N/A	Valid



Permits and/or Licences	Permit. No. / Account No.	Valid From	Expiry Date	Status
Registration as a Waste Producer for Clear Water Bay Road and New Clear Water Bay Road (From the intersection of Fei Ngo Shan Road to Tai Pan Court) and on Sau Road (From the intersection of New Clear Water Bay Road to 9 Anderson Road	5213-831-C4239-08	6 Aug 2018	N/A	Valid
Registration as a Waste Producer for Sau Mau Ping Area Between Anderson Road and On Sau Road, next to Oi Tat House	5213-292-C4239-06	6 Aug 2018	N/A	Valid
Water Discharge Licence				
Water Pollution Ordinance Licence for Lin Tak Road to Sau Mau Ping Road including Tseung Kwan O Tunnel Toll Plaza	WT00032742-2018	18 Jan 2019	31 Jan 2024	Valid
Water Pollution Ordinance Licence for Sau Mau Ping Area between Anderson Road and On Sau Road, next to Oi Tat House	WT00033223-2019	31 Jan 2019	31 Jan 2024	Valid
Water Pollution Ordinance Licence for Sau Mau Ping Area at south part of Hiu Ming Street playground	WT00033224-2019	21 Mar 2019	31 Mar 2024	Valid
Water Pollution Ordinance Licence for intersection of Fei Ngo Shan Road to Tai Pan Court and on Sau Road (From the intersection of New Clear Water Bay Road to 9 Anderson Road	WT00033299-2019	5 Mar 2019	31 Mar 2024	Valid

3.2 Status of Submission under the EP-513/2016

3.2.1. A summary of the current status on submission under EP-513/2016 is shown in *Table 3.2*.

Table 3.2 Summary of submission status under EP-513/2016

EP Condition	Submission	Date of Submission
Condition 1.12	Notification of Commencement Date of Works	24 September 2018
Condition 2.10	Management Organization of Main Construction Companies	27 September 2018
Condition 2.11	Submission of Design Drawing(s) of the Project	28 September 2018
Condition 2.12	Submission of Landscape and Visual Mitigation Plan(s)	28 September 2018



EP Condition	Submission	Date of Submission
Condition 2.14 (a) and 2.15	Submission of Detailed Vegetation Survey Report (2nd submission)	7 December 2018
Condition 2.14 (b) and 2.15	Submission of Transplantation Proposal	7 December 2018
Condition 3.3	Submission of Baseline Environmental Monitoring Report (2nd submission)	18 December 2018



4 Monitoring Requirements

4.1 Noise Monitoring

NOISE MONITORING STATIONS

4.1.1. The noise monitoring stations for the Project are listed and shown in *Table 4.1* and *Figure 4.1*& <u>4.2.</u>

Table 4.1 Noise Monitoring Station

Monitoring Station ID	Monitoring Location	Measurement Type	Level (in terms of no. of floor)
NMC01	Kei Shun Special School	Façade	G/F
NMC02	Shun Lee Disciplined Services Quarters Block 6	Façade	3/F podium
NMC03	Sienna Garden Block 6	Free-field	G/F
NMC04	Po Tat Estate Tat Kai House	Free-field	3/F podium
NMC05	Hong Wah Court Block B Yee Hong House	Façade	G/F

NOISE MONITORING PARAMETERS, FREQUENCY AND DURATION

- 4.1.2. Noise monitoring shall be carried out at all the designated monitoring stations. The monitoring frequency shall depend on the scale of the construction activities. The following is an initial guide on the regular monitoring frequency for each station on a weekly basis when noise generating activities are underway:
 - One set of measurements between 0700-1900 hours on normal weekdays (six consecutive Leq/5min readings);
 - One set of measurements between 1900-2300 hours;
 - One set of measurements between 2300-0700 hours of next day; and
 - One set of measurements between 0700-2300 hours on holidays (three consecutive Leq/5min readings).
- 4.1.3. For the latter 3 sets of measurements specified in Section 4.1.2 above, one set of measurements shall at least include 3 consecutive Leq (5min) results.
- 4.1.4. Supplementary information for data auditing, statistical results such as L10 and L90 shall also be obtained for reference.
- 4.1.5. If a school exists near the construction activity, noise monitoring shall be carried out at the monitoring stations for the schools during the examination periods. The ET leader shall liaise with the school's personnel and the examination authority to ascertain the exact dates and times of all examination periods during the course of the contract.



MONITORING EQUIPMENT

4.1.6. Noise monitoring was performed using sound level meter at the designated monitoring locations. The sound level meters shall comply with the International Electrotechnical Commission Publications 651:1979 (Type 1) and 804:1985 (Type 1) specifications. Acoustic calibrator shall be deployed to check the sound level meters at a known sound pressure level. Brand and model of the equipment is given in Table 4.2.

Table 4.2 Noise Monitoring Equipment

Equipment	Brand and Model	Series Number	
Integrated Sound Lovel Mater	NTi XL2	A2A-15269-E0	
Integrated Sound Level Meter	Larson Davis LxT	0005098	
Acoustic Calibrator	Larson Davis CAL200	13098 13437	

4.1.7. The calibration certificates of the noise monitoring equipment are attached in <u>Appendix 4.2.</u>

SAMPLING PROCEDURE AND MONITORING EQUIPMENT

4.1.8. Monitoring Procedure

- (a) The monitoring station shall normally be at a point 1m from the exterior of the sensitive receiver's building façade and be at a position 1.2m above the ground.
- (b) Façade measurements were made at the monitoring locations. For free-field measurement, a correction factor of +3 dB (A) would be applied.
- (c) The battery condition was checked to ensure the correct functioning of the meter.
- (d) Parameters such as frequency weighting, the time weighting and the measurement time were set as follows:
- (e) Frequency weighting: A, Time weighting: Fast, Measurement time set: continuous 5 mins
- (f) Prior and after to the noise measurement, the meter was checked using the acoustic calibrator for 94dB (A) at 1000 Hz. If the difference in the calibration level before and after measurement was more than ±1 dB (A), the measurement would be considered invalid and repeat of noise measurement would be required after re-calibration or repair of the equipment.
- (g) Noise measurements shall not be made in fog, rain, wind with a steady speed exceeding 5m/s or wind with gusts exceeding 10m/s. The wind speed shall be checked with a portable wind speed meter capable of measuring the wind speed in m/s.
- 4.1.9. Maintenance and Calibration



- (a) The microphone head of the sound level meter was cleaned with soft cloth at regular intervals.
- (b) The sound level meter and calibrator were calibrated at yearly intervals.

EVENT AND ACTION PLAN

4.1.10. Noise Standards for Daytime Construction Activities are specified under EIAO-TM. The Action and Limit levels for construction noise are defined in **Table 4.3** and <u>Appendix 4.1</u>. Should non-compliance of the criteria occurs, action in accordance with the Event and Action Plan in <u>Appendix 6.1</u> shall be carried out.

		Limit Level (dB(A))				
Monitoring Station	Action Level	0700-1900 hrs on normal weekdays	Sundays): and			
NMC01		65 / 70 ¹				
NMC02	When one	75				
NMC03	documented complaint is	75	60 / 65 / 70 ³	45 / 50 / 55 ³		
NMC04	received	75				
NMC05		75				

Table 4.3 Action and Limit Level for Noise Monitoring

Remark 1: Limit level of NMC01 - Kei Shun Special School reduce to 65 dB (A) during examination periods if any.

Remark 2: Construction noise during restricted hours is under the control of Noise Control Ordinance Limit Level to be selected based on Area Sensitivity Rating.

Remark 3: Limit Level for restricted hour monitoring shall act as reference level only. Investigation would be conducted on CNP compliance if exceedance recorded during restricted hour noise monitoring period.

4.2 Air Monitoring

AIR QUALITY MONITORING STATIONS

4.2.1. The air monitoring stations for the Project are listed and shown in *Table 4.4* and *Figure 4.3* & 4.4.

16



Monitoring Station ID	Monitoring Location	Level (in terms of no. of floor)
NCWBR_AMS-1	Shun Lee Fire Station	2/F Roof
NCWBR_AMS-2	Shun Lee Estate Lee Hang House	G/F
NCWBR_AMS-3	Shun Lee Disciplined Services Quarters (Block 6)	4/F podium
NCWBR_AMS-4	Sienna Garden	G/F
NCWBR_AMS-5	Shun Chi Court Shun Fung House	Roof
LTR_AMS-1	St Edward's Catholic Primary School	G/F
LTR_AMS-2 Environmental Protection Department's Restored Landfill Site Office		G/F
LTR_AMS-3	Po Tat Estate Tat Kai House	3/F podium

Table 4.4 Air Monitoring Station

AIR MONITORING PARAMETERS, FREQUENCY AND DURATION

- 4.2.2. One-hour TSP levels should be measured to indicate the impacts of construction dust on air quality.
- 4.2.3. The sampling frequency of at least three times in every six-days should be undertaken when the highest dust impact occurs.

SAMPLING PROCEDURE AND MONITORING EQUIPMENT

- 4.2.4. Monitoring Procedures
 - (a) Check the calibration period of portable direct reading dust meter prior to monitoring (The direct reading dust meter was calibrated at 2-years interval and checked with High Volume Sampler (HVS) yearly.)
 - (b) Record the site condition near / around the monitoring stations.
 - (c) Install the portable direct reading dust meter to the monitoring location.
 - (d) Slide the power switch to turn the power on.
 - (e) Check of portable direct reading dust meter to ensure the equipment operation in normal condition.
 - (f) Select the period of measurement to 60mins.
 - (g) Check and set the correct time.
 - (h) Select the appropriate unit display for the equipment.
 - Slide the power switch to turn the power off when the monitoring period ended (3 times 1 hour TSP monitoring per day).
 - (j) Uninstall the portable direct reading dust meter



- (k) Collected the sampled data for analysis.
- (I) Remark: Procedures (c) to (h) may be different subject to the brands and models of portable direct reading dust meter
- 4.2.5. Maintenance and Calibration
 - (a) The direct reading dust meter was calibrated at 2-years interval and checked with High Volume Sampler (HVS) yearly to determine the accuracy and validity of the results measured.
 - (b) Checking of direct reading dust meter will be carried out in order to determine the conversion factor between the direct reading dust meter and the standard equipment, HVS. The comparison check is to be considered valid based on correlation coefficient checked by HOKLAS laboratory.
- 4.2.6. The 1-hour TSP air quality monitoring was performed by using portable direct reading dust meters at each designated monitoring station. The brand and model of the equipment are given in **Table 4.5**.

Equipment	Brand and model	Series Number
Portable direct reading dust meter	Met One BT- 645	X19299 X19296 X19297 X19295 R22586 R22584
	Met One AEROCET 831	W14016 W15448 W15449 W16848 R14332

Table 4.5 Air Quality Monitoring Equipment

4.2.7. The calibration certificates of the air quality monitoring equipment are attached in <u>Appendix</u> <u>4.2.</u>

WIND DATA

4.2.8. The representative wind data from Tate's Cairn HKO Automatic Weather Station and Tseung Kwan O HKO Automatic Weather Station were obtained covering the 1-hr TSP monitoring periods. The wind data were extracted and shown in <u>Appendix 4.3</u>.

EVENT AND ACTION PLAN

4.2.9. The Action and Limit levels for construction air quality are defined in Table 4.6 and <u>Appendix</u>
 <u>4.1</u>. Should non-compliance of the air quality criteria occur, action in accordance with the Event and Action Plan in <u>Appendix 6.1</u> shall be carried out.



Monitoring Locations	1-hour TSP Level in μg/m3		
	Action Level	Limit Level	
NCWBR_AMS-1	284.4	500.0	
NCWBR_AMS-2	282.4	500.0	
NCWBR_AMS-3	287.9	500.0	
NCWBR_AMS-4	281.6	500.0	
NCWBR_AMS-5	270.0	500.0	
LTR_AMS-1	272.1	500.0	
LTR_AMS-2	281.1	500.0	
LTR_AMS-3	285.1	500.0	

4.3 Water Quality Monitoring

WATER QUALITY MONITORING STATIONS

4.3.1. Water quality monitoring was undertaken at 4 monitoring stations in the reporting month. The proposed water quality monitoring stations of the Project are shown in *Table 4.7* and *Figure* <u>4.5</u> & <u>4.6</u>.

 Table 4.7
 Marine Water Quality Stations for Water Quality Monitoring

Inland Water	Stations	Description	Easting	Northing
Channelized nullah	E	Upstream Control Station	841329	821753
across the Project site	F	Downstream Impact Station	841469	821635
Ma Yau Tong Stream	Н	Upstream Control Station	843008	819880
	I	Downstream Impact Station	842652	819573

WATER QUALITY PARAMETERS, FREQUENCY AND DURATION

- 4.3.2. The levels of dissolved oxygen (DO), turbidity and pH shall be measured in situ while suspended solids (SS) is determined by laboratory analysis at all the designated monitoring stations.
- 4.3.3. In association with the water quality parameters, other relevant data shall also be recorded, such as monitoring location / position, time, water temperature, salinity, DO saturation, weather conditions, and any special phenomena underway near the monitoring station.



- 4.3.4. The sampling frequency of at least three days per week should be undertaken when the highest dust impact occurs. Upon completion of the construction works, the monitoring exercise at the designated monitoring locations should be continued for four weeks in the same manner as the impact monitoring.
- 4.3.5. The interval between two sets of monitoring should not be less than 36 hours except where there are exceedances of Action and/or Limit Levels, in which case the monitoring frequency will be increased.
- 4.3.6. Replicate in-situ measurements should be carried out in each sampling event.

SAMPLING PROCEDURES AND MONITORING EQUIPMENT

Dissolved Oxygen And Temperature Measuring Equipment

- 4.3.7. The instrument should be a portable, weatherproof dissolved oxygen measuring instrument complete with cable, sensor, comprehensive operation manuals, and use a DC power source. It should be capable of measuring:
 - a dissolved oxygen level in the range of 0-20 mg/l and 0-200% saturation
 - a temperature of 0-45 degree Celsius
- 4.3.8. It should have a membrane electrode with automatic temperature compensation complete with a cable. Sufficient stocks of spare electrodes and cables should be available for replacement where necessary. (e.g. YSI model 59 meter, YSI 5739 probe, YSI 5795A submersible stirrer with reel and cable or an approved similar instrument).
- 4.3.9. Should salinity compensation not be build-in in the DO equipment, in-situ salinity shall be measured to calibrate the DO equipment prior to each DO measurement.

Turbidity Measurement Instrument

4.3.10. The instrument should be a portable, weatherproof turbidity-measuring instrument complete with comprehensive operation manual. The equipment should use a DC power source. It should have a photoelectric sensor capable of measuring turbidity between 0-1000 NTU and be complete with a cable (e.g. Hach model 2100P or an approved similar instrument).

Sampler

4.3.11. Due to low water level as mentioned in Section 6.4.3 of the EIA report, bucket sampler (Approximate 1L) will be use instead of water sampler in order to obtain surface water sample without disturb the stream sediment and collect representative results.

<u>Salinity</u>

4.3.12. A portable salinometer capable of measuring salinity in the range of 0-70 ppt shall be provided for measuring salinity of the water at each of monitoring location.



MONITORING METHODOLOGY

- 4.3.13. Monitoring Procedure
 - (a) The condition near the monitoring stations shall be observed and recorded on the data log sheet.
 - (b) Check of sensors and electrodes with certified standard solutions before each use.
 - (c) Wet bulb calibration for a DO meter should be carried out before measurement.
 - (d) Sample would be taken using bucket sampler at surface level.
 - (e) Transfer the sampled water carefully into cleaned water bottles (2x 1000ml) provided by the laboratory at the spot after the collection of the water sample for the subsequent laboratory Suspended Solid testing.
 - (f) Transfer the sampled water from the bucket sampler to the rinsed water container for in-situ measurement (In case of the in-situ measurement cannot be carried at spot due to safety and adverse weather condition, sampled water from the bucket sampler will be transfer to cleaned water bottles provided by laboratory. Then, In-situ measurement will be conducted at a safe location which sampled water inside cleaned water bottle will be transfer to the rinsed water container for in-situ measurement) In-situ measurement shall be measured in duplicate.
 - (g) Parameters including Water Temperature (°Q, pH (units), Salinity (ppt), DO (mg/L), DO saturation (%) will be measured by the Multifunctional Meter and Turbidity (NTU) will be measured by turbid meter. (Water Temperature and Salinity will be measured as reference parameters)
 - (h) Record the result on the data log sheet and record any special finding during / after in-situ measurement.
 - The water sample bottles will be stored in a cool box (at cooled to 4°C without being frozen), which shall be delivered to HOKLAS laboratory (ALS Technichem (HK) Pty Ltd) for further testing to determine the level of SS.
- 4.3.14. Maintenance and Calibration
 - (a) The responses of sensors and electrodes of the water quality monitoring equipment were cleaned and checked at regular intervals.
 - (b) DO meter (Multifunctional Meter) and turbid meter was certified by a laboratory accredited under HOKLAS or any other international accreditation scheme, and subsequently re-calibrated at three monthly intervals.
- 4.3.15. Brand and model of the equipment are given in Table 4.8.

Table 4.8Water Quality Monitoring Equipment

Equipment	Brand and model	Series Number
Multifunctional Meter	YSI Professional Plus	14E100105 16J100298



Turbid meter	Xin Rui WGZ-3B	1807063 1807079
--------------	----------------	--------------------

4.3.16. The calibration certificates of the water quality monitoring equipment are attached in Appendix 4.2.

LABORATORY MEASUREMENT / ANALYSIS

4.3.17. Analysis of suspended solids has been carried out in a HOKLAS accredited laboratory, which is ALS Technichem (HK) Pty Ltd.

EVENT AND ACTION PLAN

4.3.18. The Action and Limit levels for construction water quality are defined in **Table 4.9** and <u>Appendix 4.1</u>. Should the monitoring results of the water quality parameters at any designated monitoring station exceed the water quality criteria, action in accordance with the Event and Action Plan in <u>Appendix 6.1</u> shall be carried out.

Monitoring	Monitoring Surface pH		Surfa	ce DO	Surf	ace	Surfa	ce SS
Station			(mg/L)		Turbidity (NTU)		(mg/L)	
	Action	Limit	Action	Limit	Action	Limit	Action	Limit
	Level	Level	Level	Level	Level	Level	Level	Level
E	-	-	-	-	-	-	-	-
F	Beyond the range of 6.6-8.4	Beyond the range of 6.5-8.5	5.8	5.5	24.4	32.7	17.0	23.8
н	-	-	-	-	-	-	-	-
I	Beyond the range of 6.6-8.4	Beyond the range of 6.5-8.5	5.5	5.4	206.9	214.2	172.8	201.4

Table 4.9 Action and Limit Level for Water Quality Monitoring

*Remarks:

The value of 1.0mg/L was taken as the value for measurement with suspended solid level of <1.0mg/L for Action and Limit level calculation.

It is recommended that upstream monitoring station (monitoring station E and H) would be taken as control reference for exceedance investigation only. Action and limit level would not be establish using the baseline data.



5. Monitoring Results

- 5.0.1 The environmental monitoring will be implemented based on the division of works areas of each designed projects. Overall layout showing work areas and monitoring stations is shown in <u>Figure 2.1</u> and Figure 4.1 4.6 respectively.
- 5.0.2 The environment monitoring schedules for reporting month and coming month are presented in Appendix 5.1.

5.1 Noise Monitoring Results

- 5.1.1 All noise monitoring was conducted as scheduled in the reporting month.
- 5.1.2 On 2, 8, 15, 25 and 30 April 2019 at NMC03, the average noise level was greater than the limit level, but after considering the baseline level, the construction noise level calculated was lower than the limit level. Therefore, no action or limit level exceedance was recorded in the reporting period.
- 5.1.3 There was no examination period for NMC01 during the reporting period.
- 5.1.4 Noise monitoring results measured in this reporting period are reviewed and summarized. Details of noise monitoring results and graphical presentation can be referred in <u>Appendix</u> <u>5.2</u>.

5.2 Air Monitoring Results

- 5.2.1 All 1-hour TSP monitoring was conducted as scheduled in the reporting month.
- 5.2.2 No action or limit level exceedance was recorded in the reporting period.
- 5.2.3 Air quality monitoring results measured in this reporting period are reviewed and summarized. Details of air monitoring results and graphical presentation can be referred in <u>Appendix 5.3.</u>

5.3 Water Quality Monitoring Results

- 5.3.1 All water quality monitoring was conducted as scheduled in the reporting month.
- 5.3.2 No water can be collected at Station E on 1, 3, 6, 8, 10, and 12 April 2019 as the station was dried out during the monitoring scheduled in the reporting month.

One (1) suspend solid limit level exceedances were recorded at Station F on 12 April 2019. After investigation, the exceedances were concluded as non-project related.



One (1) turbidity limit level exceedances were recorded at Station F on 12 April 2019. After investigation, the exceedances were concluded as non-project related.

5.3.3 Water quality monitoring results measured in this reporting period are reviewed and summarized. Details of water quality monitoring results and graphical presentation can be referred in <u>Appendix 5.4</u>.

5.4 Waste Management

5.4.1 The quantities of waste for disposal in the Reporting Period are summarized in Table 5.1 and Table 5.2. The Monthly Summary Waste Flow Table is shown in <u>Appendix 5.5.</u> Whenever possible, materials were reused on-site as far as practicable.

Waste Type	Quantity (this month)	Quantity (Project commencement to the end of last month)	Cumulative Quantity-to-Date	Disposal Location
Hard Rock and Large Broken Concrete (Inert) (in '000m3)	0	0	0	Nil
Reused in this Contract (Inert) (in '000m3)	0	0	0	Nil
Reused in other Projects (Inert) (in '000m3)	0	0	0	Nil
Disposal as Public Fill (Inert) (in '000m3)	1.505	1.724	3.229	TKO137

Table 5.1 Summary of Quantities of Inert C&D Materials



Waste Type	Quantity (this month)	Quantity (Project commencement to the end of last month)	Cumulative Quantity-to-Date	Disposal Location
Metals (in '000kg)	0	0.026	0.026	Nil (waste recycle was arranged)
Paper / Cardboard Packing (in '000kg)	0	0.425	0.425	Nil (waste recycle was arranged)
Plastics (in '000kg)	0	0.034	0.034	Nil (waste recycle was arranged)
Chemical Wastes (in '000kg)	0	0	0	Nil
General Refuses (in '000m3)	0	0.017	0.017	SENT

Table 5.2 Summary of Quantities of C&D Wastes



6. Compliance Audit

- 6.0.1. The Event Action Plan for construction noise, air quality and water quality are presented in <u>Appendix 6.1.</u>
- 6.0.2. The summary of exceedance is presented in <u>Appendix 6.2.</u>

6.1 Noise Monitoring

6.1.1 No action or limit level exceedance was recorded in the reporting period.

6.2 Air Quality Monitoring

6.2.1 No action or limit level exceedance was recorded in the reporting period.

6.3 Water Quality Monitoring

- 6.3.1 No water can be collected at Station E on 1, 3, 6, 8, 10, and 12 April 2019 as the station was dried out during the monitoring scheduled in the reporting month.
- 6.3.2 One (1) suspend solid limit level exceedances were recorded at Station F on 12 April 2019. After investigation, the exceedances were concluded as non-project related.

One (1) turbidity limit level exceedances were recorded at Station F on 12 April 2019. After investigation, the exceedances were concluded as non-project related.

6.4 Review of the Reasons for and the Implications of Non-compliance

- 6.4.1 No environmental non-compliance was recorded in the reporting month.
- 6.5 Summary of action taken in the event of and follow-up on non-compliance
- 6.5.1 There was no particular action taken since no non-compliance was recorded in the reporting period.



7. Environmental Site Audit

- 7.0.1. Within this reporting month, weekly environmental site audits were conducted on 4, 11, 16 and 25 April 2019. IEC attended the joint site inspection on 16 April 2019.
- 7.0.2. No non-compliance was found during the site inspection while reminders on environmental measures were recommended. **Results and findings of these inspections in this reporting month are listed below in** Table 7.1.

Date	ltem	Reminder(s)/ Observation(s)	Action taken by Contractor	Outcome
16-4-2019	20190416_01	The oil was observed going into the gully at RIW3 at Lin Tak Road. The contractor was reminded to provide proper protection for gullies nearby also.	Oil stain was removed and gully was protected by sand bag	Completion as observed on 25 Apr 2019.

Table 7.1 Summary of Environmental Inspections

- 7.0.3. Within this reporting month, biweekly landscape site audits were conducted on 10 and 24 April 2019.
- 7.0.4. No non-compliance was found during the landscape site inspection.



8. Complaints, Notification of Summons and Prosecution

- 8.0.1. No environmental complaint was received in the reporting period.
- 8.0.2. The details of cumulative complaint log and updated summary of complaints are presented in Appendix 8.1.
- 8.0.3. Cumulative statistic on complaints and successful prosecutions are summarized in **Table 8.1** and **Table 8.2** respectively.

Table 8.1 Cumulative Statistics on Complaints

Reporting Period	No. of Complaints	
April 2019	0	
Project commencement to the end of February 2019	0	
Total	0	

Table 8.2 Cumulative Statistics on Successful Prosecutions

Environmental Parameters	Cumulative No. Brought Forward	No. of Successful Prosecutions this month (Offence Date)	Cumulative No. Project-to-Date
Air	-	0	0
Noise	-	0	0
Water	-	0	0
Waste	-	0	0
Total	-	0	0



9. Conclusion

- 9.0.1. The EM&A programme was carried out in accordance with the EM&A Manual requirements, minor alterations to the programme proposed were made in response to changing circumstances.
- 9.0.2. The performance of the environmental management system of the previous three months (quarter) was generally satisfied. Mitigation measures according to the environmental mitigation implementation schedule and the EIA were generally implemented by the Contractor. Hence, the EM&A programme was considered effective and shall be maintained. The status of the water quality station shall be kept in view, as station E usually was dried out.
- 9.0.3. The scheduled construction activities and the recommended mitigation measures for the coming 2 months are listed in **Table 9.1**. The construction programmes of the Project are provided in <u>Appendix 9.1</u>.

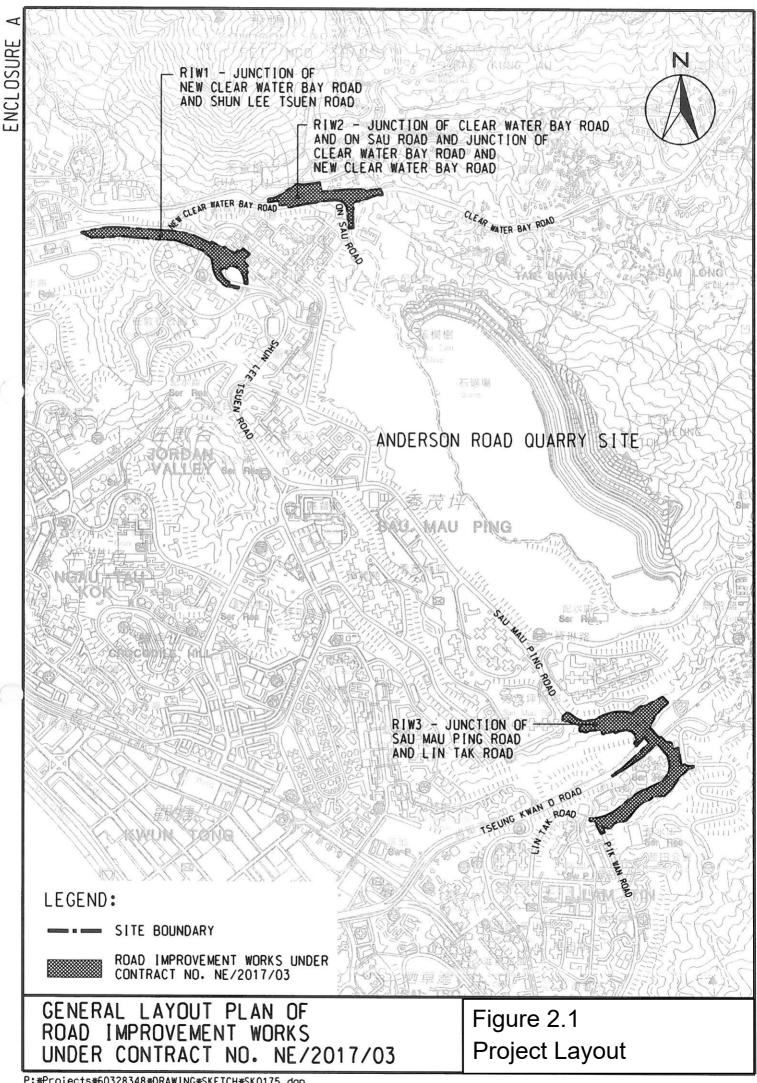
Table 9.1 Construction Activities and Recommended Mitigation Measures in ComingReporting 2 Months

Key Construction Works	Recommended Mitigation Measures	
• Arrangement for TTA Trial run at Slip	Dust control during dust generating works;	
Road 2 (RIW1);	• Implementation of proper noise pollution control;	
• Piling Platform Construction (RIW1);	and	
• Pull-out test for soil nail construction	• Provision of protection to ensure no runoff out of	
(RIW2);	site area or direct discharge into public drainage	
• Remove existing central median on	system.	
Clear Water Bay Road (RIW2);		
• Construct site access at Slope D1, D2		
and D3;		
• Haul construction for Slope D1 and D3;		
• Erect safety fencing of Slope D3.		



Figure 2.1

Project Layout



P:*Proiects*60328348*DRAWING*SKETCH*SK0175.don



Figure 2.2

Project Organization Chart



Project Organization Chart

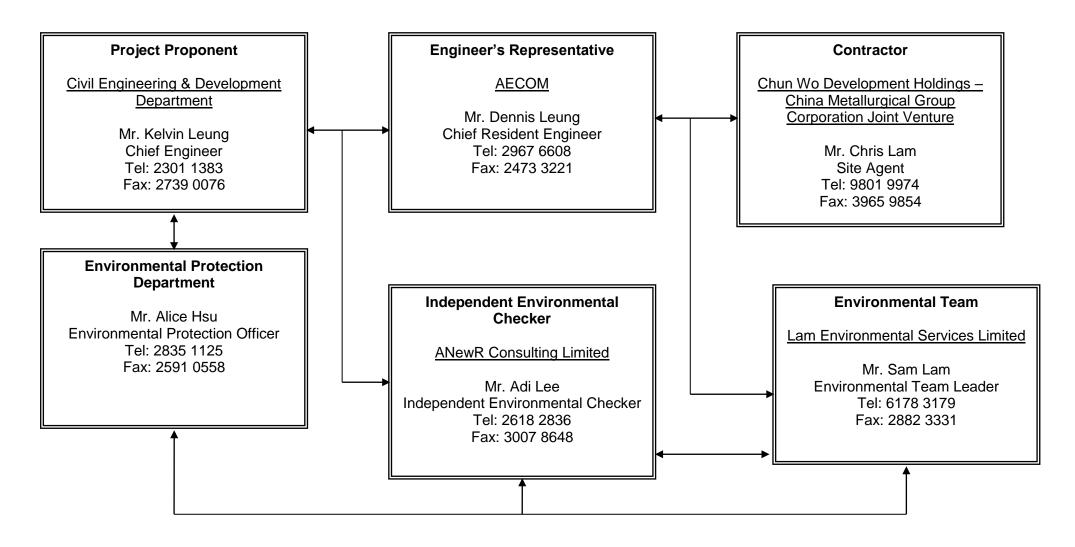
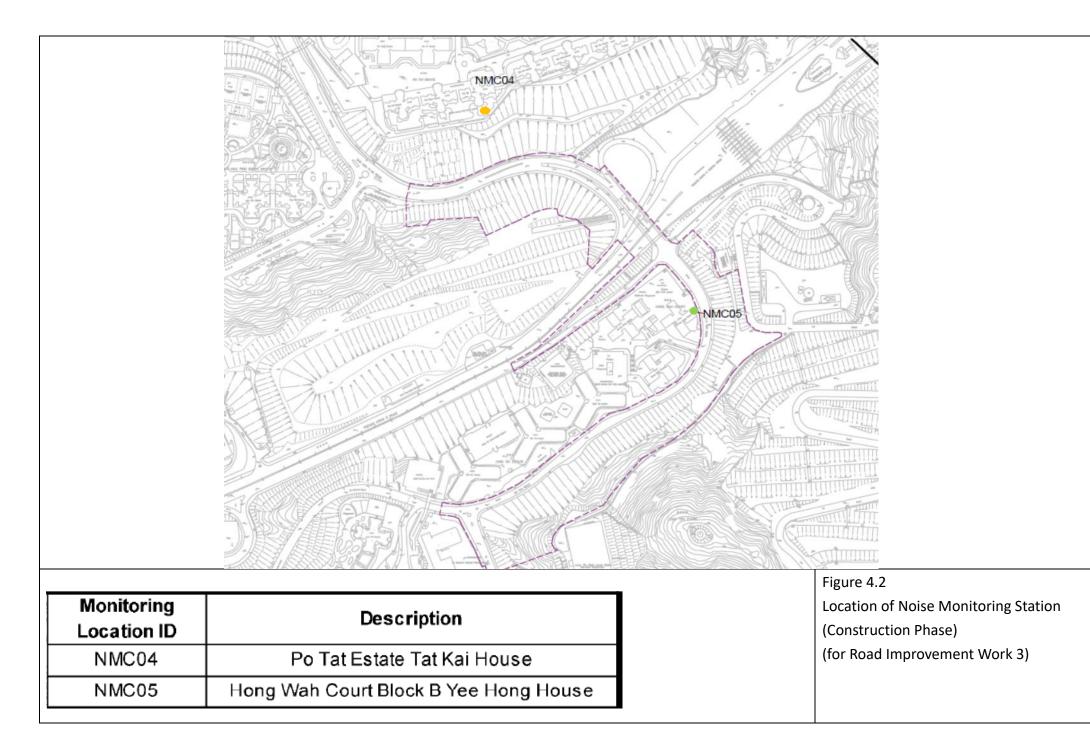


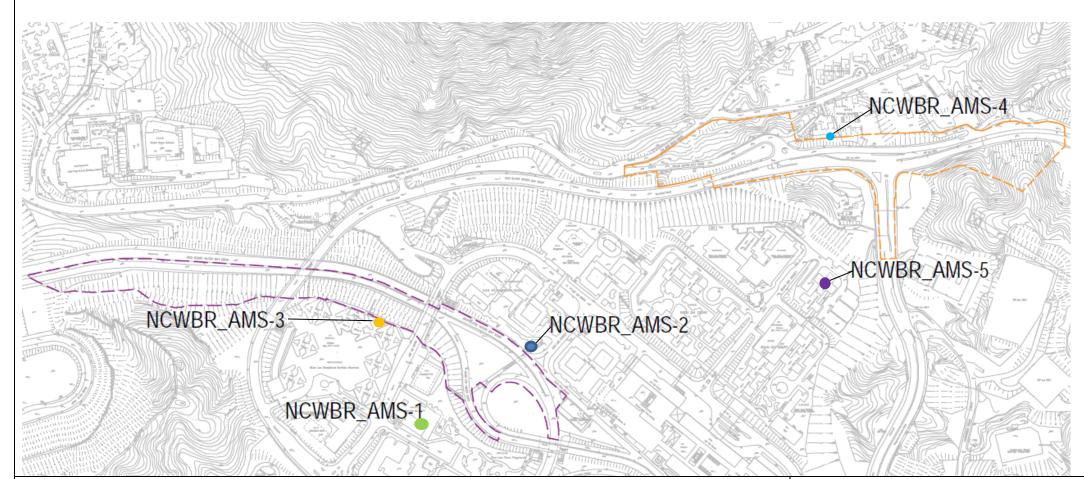


Figure 4.1 to Figure 4.6

Locations of Monitoring Stations

NMC01	Kei Shun Special School Shun Lee Disciplined Services Quarters Block 6	
Voise Monitoring	g Station (Construction Phase)	
Monitoring Location ID	Description	Figure 4.1 Location of Noise Monitoring Station (Construction Phase) (for Road Improvement Work 1 & 2)



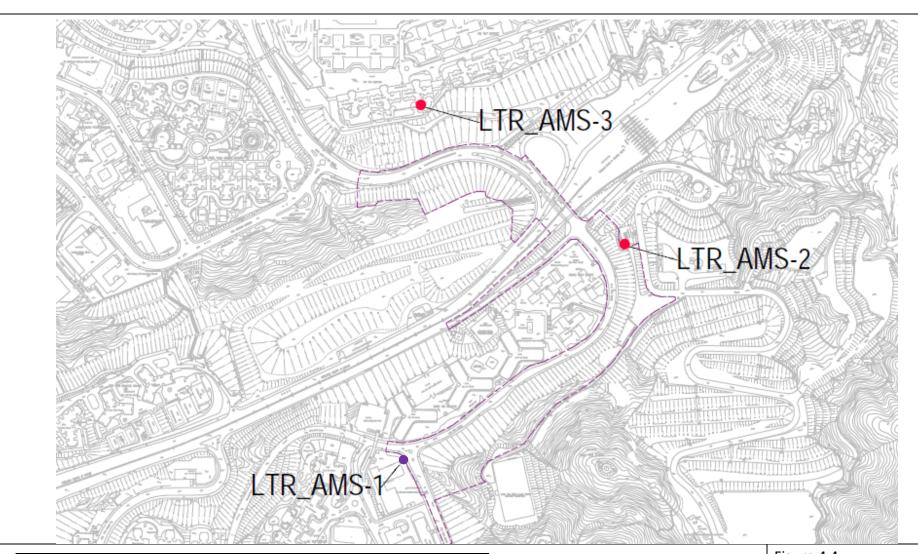


Monitoring Station ID	EIA ID	Location
NCWBR RIW		
NCWBR_AMS-1	ASLF-1	Shun Lee Fire Station
NCWBR_AMS-2	ASLE-21	Shun Lee Estate Lee Hang House
NCWBR_AMS-3	ASLD-10	Shun Lee Disciplined Services Quarters (Block 6)
NCWBR_AMS-4	AFNS-3	Sienna Garden
NCWBR_AMS-5	ASCC-05	Shun Chi Court Shun Fung House

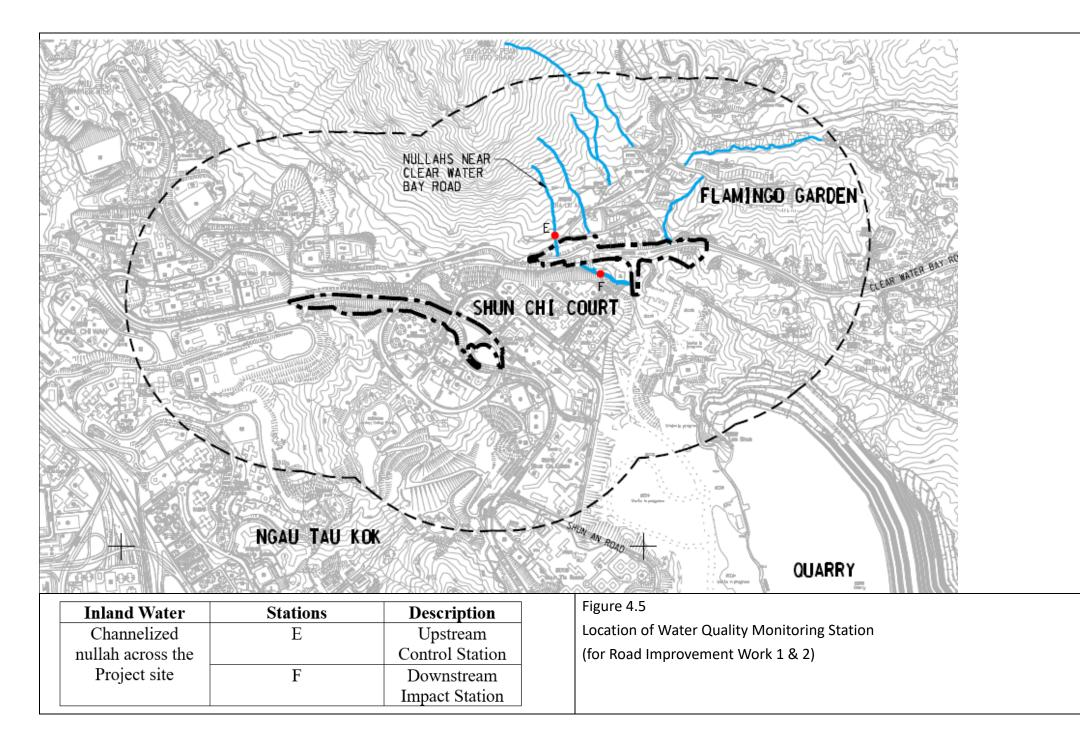
Figure 4.3

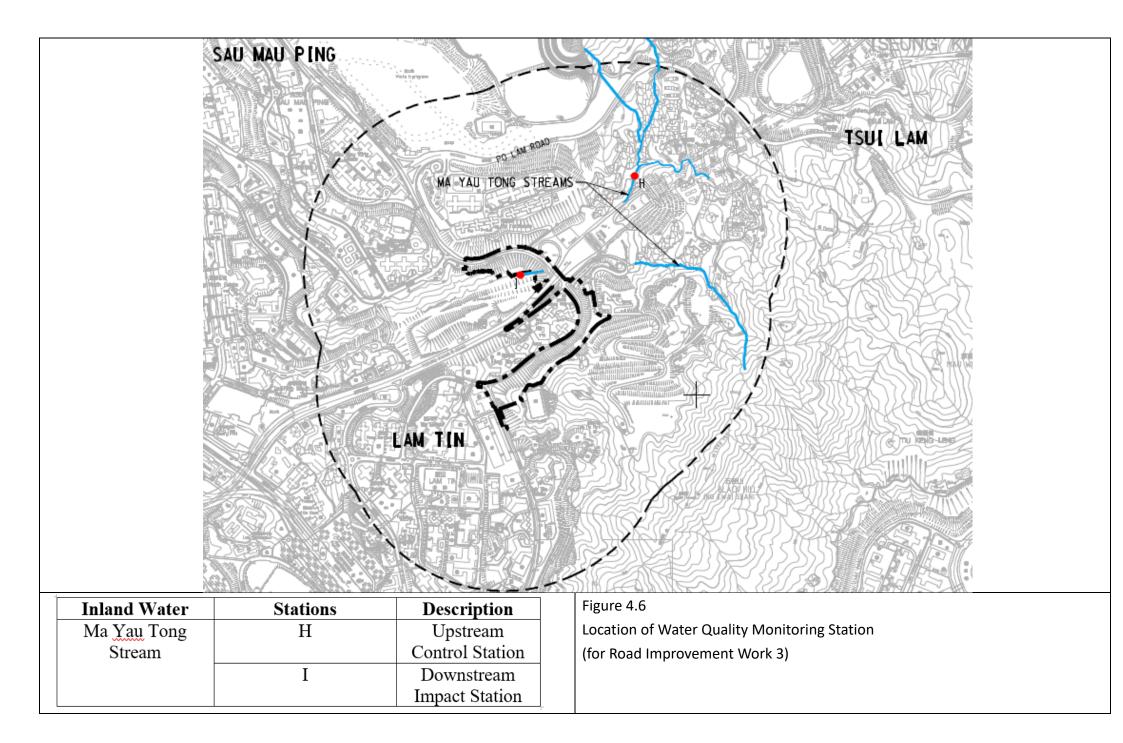
Location of Air Quality Monitoring Station

(for Road Improvement Work 1 & 2)



Monitoring Station ID	EIA ID	Location
LTR RIW		
LTR_AMS-1	ASECP-2	St Edward's Catholic Primary School
LTR_AMS-2	AEPD-01	Environmental Protection Department's Restored Landfill Site Office
LTR_AMS-3	APTE-14	Po Tat Estate Tat Kai House







Appendix 3.1

Environmental Mitigation Implementation Schedule

APPENDIX C - IMPLEMENTATION SCHEDULE OF MITIGATION MEASURES

Introduction

This chapter presents the implementation schedule of mitigation measures for the Project. **Table C.1** summarizes the details of the recommended mitigation measures for all works areas. For each recommended mitigation measure, both the location and timing for the mitigation measures have clearly been identified as well as the parties responsible for implementing the mitigation measures and for maintenance (where applicable).

Table C.1 Implementation Schedule of Mitigation Measures

	Recommeded Mitigation Measures	Location of the	Implementation	Impl	ementa	tion Sta	age ⁽¹⁾	Relevant
EIA Ref.		Measures	Agent	Des	С	0	Dec	Legislation and Guidelines
Air Quality	Impact (Construction Phase)							
4.7.1	Hourly watering with intensity of 0.0455 L/m ² (tentatively) on the active construction area so as to achieve a dust removal efficiency of 87.5%.	Active works areas	CEDD/Contractor		~			EIAO-TM, AQOs
4.7.2	 To minimize the dust impact to the surrounding ASRs, dust suppression measures stipulated in the Air Pollution Control (Construction Dust) Regulation should be incorporated to control dust emission from the site. Major control measures relevant to this Project are listed below, and they are recommended to be included in relevant contract documents. 	All works areas	CEDD/Contractor		~			Air Pollution Control (Construction Dust) Regulation
	 Any excavated or stockpile of dusty material should be covered entirely by impervious sheeting or sprayed with water to maintain the entire surface wet and then removed or backfilled or reinstated where practicable within 24 hours of the excavation or unloading; 							
	 Any dusty material remaining after a stockpile is removed should be wetted with water and cleared from the surface of roads; 							
	 A stockpile of dusty material should not extend beyond the pedestrian barriers, fencing or traffic cones; 							
	- The load of dusty materials on a vehicles leaving a construction site should be covered entirely by impervious sheeting to ensure that the dusty materials do not leak form the vehicle;							

		Location of the	Implementation	Impl	ementa	tion Sta	age ⁽¹⁾	Relevant
EIA Ref.	Recommeded Mitigation Measures	Measures	Agent	Des	С	0	Dec	Legislation and Guidelines
	 Where practicable, vehicles washing facilities including a high pressure water jet should be provided at every discernible or designated vehicle exit point. The area where vehicle washing takes place and the road section between the washing facilities and the exit point should be paved with concrete, bituminous materials or hardcores; 							
	- When there are open excavation and reinstatement works, hoarding of not less than 2.4m high should be provided as far as practicable along the site boundary with provision for public crossing. Good site practice shall also be adopted by the Contractor to ensure the conditions of the hoardings are properly maintained throughout the construction period;							
	 The portion of any road leading only to construction site that is within 30m of a vehicle entrance or exit should be kept clear of dusty materials; 							
	 Surfaces where any pneumatic or power-driven drilling, cutting, polishing or other mechanical breaking operation takes place should be sprayed with water or a dust suppression chemical continuously; 							
	 Any area that involves demolition activities should be sprayed with water or a dust suppression chemical immediately prior to, during and immediately after the activities so as to maintain the entire surface wet; 							
	- Where a scaffolding is erected around the perimeter of a building under construction, effective dust screens, sheeting or netting should be provided to enclose the scaffolding from the ground floor level of the building, or a canopy should be provided from the first floor level up to the highest level of the scaffolding;							
	 Any skip hoist for material transport should be totally enclosed by impervious sheeting; 							
	 Every stock of more than 20 bags of cement or dry pulverised fuel ash (PFA) should be covered entirely by impervious sheeting or placed in an area sheltered on the top and the three sides; 							

		Location of the	Implementation	Implementation Stage ⁽¹⁾			age ⁽¹⁾	Relevant
EIA Ref.	Recommeded Mitigation Measures	Measures	Agent	Des	С	0	Dec	Legislation and Guidelines
	- Cement or dry PFA delivered in bulk should be stored in a closed silo fitted with an audible high level alarm which is interlocked with the material filling line and no overfilling is allowed; and							
	- Exposed earth should be properly treated by compaction, turfing, hydroseeding, vegetation planting or sealing with latex, vinyl, bitumen, shortcrete or other suitable surface stabiliser within six months after the last construction activity on the construction site or part of the construction site where the exposed earth lies.							
Air Quality	Impact (Operational Phase)			1 1				
N/A	N/A	N/A	N/A					N/A
Noise Impa	act (Construction Phase)	·				•		·
5.8.1 – 5.8.4	 <u>Adoption of Quiet PMEs</u> To reduce the noise impacts at the affected NSRs during normal daytime working hours, mitigation measures such as adopting quiet PME and construction noise barriers are recommended. 	All works areas	CEDD/Contractor		~			EIAO-TM
	 <u>Construction Noise Barriers</u> To alleviate the construction noise impact on the affected NSRs, construction noise barriers or enclosures would be erected to provide screening from the construction plant. 							
Noise Impa	act (Operational Phase)							·
5.8.5	Direct mitigation measures in the form of Vertical Noise Barriers, Cantilevered Noise Barriers, Semi-Enclosures and Full Enclosures are proposed on the Project Roads such that the noise level would be reduced to fulfil the EIAO requirements for RIW sites at:	Project roads	CEDD/Contractor			✓		EIAO-TM
	 Sau Mau Ping Road and Lin Tak Road, J/O Clear Water Bay Road and On Sau Road and New Clear Water Bay Road and Shun Lee Tsuen Road 							

		Location of the	Implementation	Imp	ementa	tion Sta	age ⁽¹⁾	Relevant
EIA Ref.	Recommeded Mitigation Measures	Measures	Agent	Des	С	ο	Dec	Legislation and Guidelines
	•							
Water Qua	lity Impact (Construction Phase)							
6.9.1 -	Construction Site Run-off and General Construction Activities	All works areas	CEDD/Contractor		~			ProPECC PN 1/94
6.9.13	Boring and Drilling Water							Construction Site Drainage
	• Water used in ground boring and drilling for site investigation or rock / soil anchoring should as far as practicable be re-circulated after sedimentation. When there is a need for final disposal, the wastewater should be discharged into storm drains via silt removal facilities.							TM-DSS Water Pollution
	Wheel Washing Water							Control Ordinance
	• All vehicles and plant should be cleaned before they leave a construction site to minimize the deposition of earth, mud, debris on roads. A wheel washing bay should be provided at every site exit if practicable and wash-water should have sand and silt settled out or removed before discharging into storm drains. The section of construction road between the wheel washing bay and the public road should be paved with backfill to reduce vehicle tracking of soil and to prevent site run-off from entering public road drains.							
	Rubbish and Litter							
	• Good site practices should be adopted to remove rubbish and litter from construction sites so as to prevent the rubbish and litter from spreading from the site area. It is recommended to clean the construction sites on a regular basis.							
	Construction Site Run-off							
	• The site practices outlined in ProPECC PN 1/94 "Construction Site Drainage" should be followed as far as practicable to minimise surface run-off and the chance of erosion. The following measures are recommended to protect water quality and sensitive uses of the coastal area, and when properly implemented should be sufficient to adequately control site discharges so as to avoid water quality impact.							
	Surface run-off from construction sites should be discharged into storm drains via adequately designed sand/silt removal facilities							

		Location of the	Implementation	Impl	ementa	tion Sta	age ⁽¹⁾	Relevant
EIA Ref.	Recommeded Mitigation Measures	Measures	Agent	Des	С	0	Dec	Legislation and Guidelines
	such as sand traps, silt traps and sedimentation basins. Channels or earth bunds or sand bag barriers should be provided on site to properly direct stormwater to such silt removal facilities. Perimeter channels at site boundaries should be provided on site boundaries where necessary to intercept storm run-off from outside the site so that it will not wash across the site. Catchpits and perimeter channels should be constructed in advance of site formation works and earthworks.							
	• Silt removal facilities, channels and manholes should be maintained and the deposited silt and grit should be removed regularly, at the onset of and after each rainstorm to prevent local flooding. Any practical options for the diversion and re-alignment of drainage should comply with both engineering and environmental requirements in order to provide adequate hydraulic capacity of all drains. Minimum distance of 100m should be maintained between the discharge points of construction site run-off and the existing saltwater intakes. No effluent will be discharged into typhoon shelter.							
	Construction works should be programmed to minimize soil excavation works in rainy seasons (April to September). If excavation in soil cannot be avoided in these months or at any time of year when rainstorms are likely, for the purpose of preventing soil erosion, temporary exposed slope surfaces should be covered e.g. by tarpaulin, and temporary access roads should be protected by crushed stone or gravel, as excavation proceeds. Intercepting channels should be provided (e.g. along the crest / edge of excavation) to prevent storm runoff from washing across exposed soil surfaces. Arrangements should always be in place in such a way that adequate surface protection measures can be safely carried out well before the arrival of a rainstorm.							
	• Earthworks final surfaces should be well compacted and the subsequent permanent work or surface protection should be carried out immediately after the final surfaces are formed to prevent erosion caused by rainstorms. Appropriate drainage like intercepting channels should be provided where necessary.							
	 Measures should be taken to minimize the ingress of rainwater into trenches. If excavation of trenches in wet seasons is necessary, they should be dug and backfilled in short sections. Rainwater 							

		Location of the	Implementation	Impl	ementa	tion Sta	age ⁽¹⁾	Relevant
EIA Ref.	Recommeded Mitigation Measures	Measures	Agent	Des	С	0	Dec	Legislation and Guidelines
	 pumped out from trenches or foundation excavations should be discharged into storm drains via silt removal facilities. Construction materials (e.g. aggregates, sand and fill material) on sites should be covered with tarpaulin or similar fabric during rainstorms. Manholes (including newly constructed ones) should always be adequately covered and temporarily sealed so as to prevent silt, construction materials or debris from getting into the drainage system, and to prevent storm run-off from getting into foul sewers. Discharge of surface run-off into foul sewers must always be prevented in order not to unduly overload the foul sewerage system. Good site practices should be adopted to remove rubbish and litter 							
	from construction sites so as to prevent the rubbish and litter from spreading from the site area. It is recommended to clean the construction sites on a regular basis. Site Effluent							
	 There is a need to apply to EPD for a discharge licence for discharge of effluent from the construction site under the WPCO. The discharge quality must meet the requirements specified in the discharge licence. All the runoff and wastewater generated from the works areas should be treated so that it satisfies all the standards listed in the TM-DSS. The beneficial uses of the treated effluent for other on-site activities such as dust suppression, wheel washing and general cleaning etc., can minimise water consumption and reduce the effluent discharge volume. If monitoring of the treated effluent quality from the works areas is required during the construction phase of the Project, the monitoring should be carried out in accordance with the relevant WPCO licence which is under the ambit of regional office (RO) of EPD. 							
6.9.14 - 6.9.16	 <u>Accidental Spillage and Potential Contamination of Surface Water and</u> <u>Groundwater</u> Contractor must register as a chemical waste producer if chemical wastes would be produced from the construction activities. The Waste Disposal Ordinance (Cap 354) and its subsidiary regulations 	All works areas	CEDD/Contractor		✓			Waste Disposal Ordinance Waste Disposal (Chemical Waste)

	Recommeded Mitigation Measures	Location of the	Implementation	Impl	ementa	tion Sta	age ⁽¹⁾	Relevant
EIA Ref.		Measures	Agent	Des	С	ο	Dec	Legislation and Guidelines
	in particular the Waste Disposal (Chemical Waste) (General) Regulation, should be observed and complied with for control of chemical wastes.							(General) Regulation
	 Any service shop and maintenance facilities should be located on hard standings within a bunded area, and sumps and oil interceptors should be provided. Maintenance of vehicles and equipment involving activities with potential for leakage and spillage should only be undertaken within the areas appropriately equipped to control these discharges. 							The Code of Practice on the Packaging, Labelling and Storage of Chemical Wastes
	• Disposal of chemical wastes should be carried out in compliance with the Waste Disposal Ordinance. The Code of Practice on the Packaging, Labelling and Storage of Chemical Wastes published under the Waste Disposal Ordinance details the requirements to deal with chemical wastes. General requirements are given as follows:							
	 Suitable containers should be used to hold the chemical wastes to avoid leakage or spillage during storage, handling and transport; 							
	 Chemical waste containers should be suitably labelled, to notify and warn the personnel who are handling the wastes, to avoid accidents; and 							
	 Storage area should be selected at a safe location on site and adequate space should be allocated to the storage area. 							
6.9.17 -	Sewage Effluent from Construction Workforce	All works areas	CEDD/Contractor		✓			Water Pollution
6.9.18	• The construction workforce on site will generate sewage. It is recommended to provide sufficient chemical toilets in the works areas. A licensed waste collector should be deployed to clean the chemical toilets on a regular basis.							Control Ordinance
	 Notices should be posted at conspicuous locations to remind the workers not to discharge any sewage or wastewater into the surrounding environment. Regular environmental audit of the construction site will provide an effective control of any malpractices and can encourage continual improvement of environmental performance on site. It is anticipated that sewage generation during the construction phase of the project would not cause water 							

		Location of the	Implementation	Impl	ementa	tion Sta	age ⁽¹⁾	Relevant							
EIA Ref.	Recommeded Mitigation Measures	Measures	Agent	Des	С	0	Dec	Legislation and Guidelines							
	pollution problem after undertaking all required measures.														
6.9.19	 <u>Construction Works in Close Proximity of Inland Waters</u> The practices outlined in ETWB TC (Works) No. 5/2005 "Protection of natural streams/rivers from adverse impacts arising from construction works" should also be adopted where applicable to minimize the water quality impacts upon any natural streams or surface water systems. Relevant mitigation measures from the ETWB TC (Works) No. 5/2005 are listed below: 	All works areas	CEDD/Contractor		*			Water Pollution Control Ordinance							
	 Construction works close to the inland waters should be carried out in dry season as far as practicable where the flow in the surface channel or stream is low. 														
	 The use of less or smaller construction plants may be specified in areas close to the water courses to reduce the disturbance to the surface water. 														
	 Temporary storage of materials (e.g. equipment, chemicals and fuel) and temporary stockpile of construction materials should be located well away from any water courses during carrying out of the construction works. 														
	 Stockpiling of construction materials and dusty materials should be covered and located away from any water courses. 														
	 Construction debris and spoil should be covered up and/or disposed of as soon as possible to avoid being washed into the nearby water receivers. 														
	 Proper shoring may need to be erected in order to prevent soil or mud from slipping into the watercourses. 														
Water Qual	ity Impact (Operational Phase)	-	-	-	-	-	-								
6.9.20 - 6.9.23	 Best Management Practices (BMPs) to reduce storm water and non-point source pollution have been proposed for the RIW as follows: 	All works areas	CEDD/HyD	~		~		Water Pollution Control Ordinance							
	Design Measures														
	• Exposed surface shall be avoided within the RIW sites to minimize soil erosion. The development site shall be either hard paved or														

		Location of the	Implementation	Impl	ementa	tion Sta	age ⁽¹⁾	Relevant
EIA Ref.	Recommeded Mitigation Measures	Measures	Agent	Des	С	0	Dec	Legislation and Guidelines
	 covered by landscaping area where appropriate. The streams and channelized nullahs near the RIW sites will be retained to maintain the original flow path. The drainage system will be designed to avoid flooding. Green areas / tree / shrub planting etc. will be introduced along roadside amenity strips and central dividers as far as possible, which can help to reduce soil erosion. Evergreen trees species, which in general generate relatively 							
	smaller amount of fallen leaves, should be selected where possible. Devices/ Facilities to Control Pollution							
	 Screening facilities such as standard gully grating and trash grille, with spacing which is capable of screening off large substances such as fallen leaves and rubbish should be provided at the inlet of drainage system. 							
	• Road gullies with standard design and silt traps and oil interceptors should be incorporated during the detailed design to remove particles present in stormwater runoff, where appropriate.							
	Administrative Measures							
	 Good management measures such as regular cleaning and sweeping of road surface/ open areas are suggested. The road surface/ open area cleaning should also be carried out prior to occurrence rainstorm. 							
	• Manholes, as well as stormwater gullies, ditches provided at the Project sites should be regularly inspected and cleaned (e.g. monthly). Additional inspection and cleansing should be carried out before forecast heavy rainfall.							
Waste Man	agement Implication (Construction Phase)		•					
7.6.1 – 7.6.3	 <u>Good Site Practices</u> Appropriate waste handling, transportation and disposal methods for all waste arising generated during the construction works for the Project should be implemented to ensure that construction wastes do not enter the nearby streams or drainage channel. It is anticipated that adverse impacts would not arise on the 	All works areas	CEDD/Contractor		~			Waste Disposal Ordinance DEVB TCW No. 6/2010, ETWB TCW No. 19/2005

		Location of the Implementa	Implementation	Impl	ementa	age ⁽¹⁾		
EIA Ref.	Recommeded Mitigation Measures	Measures	Agent	Des	С	0	Dec	Legislation and Guidelines
	construction site, provided that good site practices are strictly followed. Recommendations for good site practices during the construction activities include:							
	 Nomination of approved personnel, such as a site manager, to be responsible for good site practices, and making arrangements for collection of all wastes generated at the site and effective disposal to an appropriate facility. 							
	 Training of site personnel in proper waste management and chemical waste handling procedures. 							
	 Provision of sufficient waste reception/ disposal points, of a suitable vermin-proof design that minimises windblown litter. 							
	 Arrangement for regular collection of waste for transport off- site and final disposal. 							
	 Appropriate measures to minimise windblown litter and dust during transportation of waste by either covering trucks or by transporting wastes in enclosed containers. 							
	 Regular cleaning and maintenance programme for drainage systems, sumps and oil interceptors. 							
	 A recording system for the amount of wastes generated, recycled and disposed (including the disposal sites) should be proposed. 							
	- A Waste Management Plan should be prepared and should be submitted to the Engineer for approval. One may make reference to <i>ETWB TCW No. 19/2005</i> for details.							
	• In order to monitor the disposal of C&D materials at landfills and public filling areas, as appropriate, and to control fly tipping, a trip- ticket system should be included as one of the contractual requirements to be implemented by an Environmental Team undertaking the Environmental Monitoring and Audit work. One may take reference to DEVB TCW No.6/2010 for details.							
7.6.4 – 7.6.5	 Waste Reduction Measures Good management and control of construction site activities/ 	All works areas	CEDD/Contractor	~	~			Waste Disposal Ordinance

		Location of the	Implementation	Impl	ementa	tion Sta	age ⁽¹⁾	Relevant
EIA Ref.	Recommeded Mitigation Measures	Measures	Agent	Des	С	0	Dec	Legislation and Guidelines
	processes can minimise the generation of waste. Waste reduction is best achieved at the planning and design stage, as well as by ensuring the implementation of good site practices. Recommendations to achieve waste reduction include:							ETWB TCW No. 19/2005
	- Segregate and store different types of construction related waste in different containers, skips or stockpiles to enhance reuse or recycling of materials and their proper disposal.							
	- Provide separate labelled bins to segregate recyclable waste such as aluminium cans from other general refuse generated by the work force, and to encourage collection by individual collectors.							
	 Any unused chemicals or those with remaining functional capacity shall be recycled. 							
	 Maximising the use of reusable steel formwork to reduce the amount of C&D materials. 							
	 Prior to disposal of C&D waste, it is recommended that wood, steel and other metals shall be separated for re-use and / or recycling to minimise the quantity of waste to be disposed of to landfill. 							
	- Adopt proper storage and site practices to minimise the potential for damage to, or contamination of, construction materials.							
	- Plan the delivery and stock of construction materials carefully to minimise the amount of waste generated.							
	 Minimize over ordering of concrete, mortars and cement grout by doing careful check before ordering. 							
	 In addition to the above measures, other specific mitigation measures are recommended below to minimise environmental impacts during handling, transportation and disposal of wastes. 							
7.6.6 – 7.6.8	Construction and Demolition Materials	All works areas	CEDD/Contractor		~			Waste Disposal Ordinance
	The C&D materials generated from site clearance, demolition of existing roads, slope excavation works, and construction of new							Waste Disposal

		Location of the	Implementation	Impl	ementa	tion Sta	age ⁽¹⁾	Relevant
EIA Ref.	Recommeded Mitigation Measures	Measures	Agent	Des	С	0	Dec	Legislation and Guidelines
	roads, retaining wall and piling works should be sorted on-site into inert C&D materials (that is, public fill) and C&D waste. To minimise the impact resulting from collection and transportation of C&D							(Chemical Waste) (General) Regulation
	materials as far as practicable. C&D waste, such as wood, plastic, steel and other metals should be reused or recycled and, as a last resort, disposed to landfill. A suitable area should be designated within the site for temporary stockpiling of C&D materials and to facilitate the sorting process. Within the stockpile areas, the following measures should be taken to control potential environmental impacts or nuisance:							Public Health and Municipal Services Ordinance (Cap. 132) - Public Cleansing and Prevention of
	 Waste such as soil should be handled and stored well to ensure secure containment; 							Nuisances Regulation
	- Covering material during heavy rainfall;							Land
	 Stockpiling area should be provided with covers and water spraying system to prevent materials from wind-blown or being washed away; 							(Miscellaneous Provisions) Ordinance
	- Locating stockpiles to minimise potential visual impacts; and							Code of Practice on the Packaging,
	- Minimising land intake of stockpile areas as far as possible.							Labelling and
	General Refuse							Storage of Chemical Wastes
	 General refuse should be stored in enclosed bins or compaction units separate from C&D materials. A reputable waste collector should be employed by the contractor to remove general refuse from the site, separately from C&D materials. An enclosed and covered area is preferred to reduce the occurrence of 'wind blown' light material. 							Packaging, Labelling and Storage of Chemical Wastes
	Chemical Wastes							
	 If chemical wastes were to be produced at the construction site, the Contractor would be required to register with the EPD as a Chemical Waste Producer, and to follow the guidelines stated in the Code of Practice on the Packaging, Labelling and Storage of Chemical Wastes. Good quality containers compatible with the chemical wastes should be used, and incompatible chemicals should be stored separately. Appropriate labels should be securely attached on each chemical waste container indicating the 							

		Location of the	Implementation	Impl	ementa	tion Sta	age ⁽¹⁾	Relevant
EIA Ref.	Recommeded Mitigation Measures	Measures	Agent	Des	С	0	Dec	Legislation and Guidelines
	corresponding chemical characteristics of the waste such as explosive, flammable, oxidizing, irritant, toxic, harmful, corrosive, etc. The Contractor shall use a licensed collector to transport the chemical wastes. The licensed collector shall deliver the waste to the Chemical Waste Treatment Centre at Tsing Yi, or other licensed facility, in accordance with the Waste Disposal (Chemical Waste) (General) Regulation.							
Waste Mar	nagement Implication (Operational Phase)							
N/A	N/A	N/A	N/A					
Land Cont	amination (Construction Phase)							
N/A	N/A	N/A	N/A					
Land Cont	amination (Operational Phase)	·				•		·
N/A	N/A	N/A	N/A					
Ecological	Impact (Terrestrial) (Construction Phase)	·				•		·
9.13.2- 9.13.5	Measures to Avoid/ Minimize Impacts to Flora Species of Conservation Importance	All works areas	CEDD/Contractor		~			EIAO-TM
	• Within the Project Site boundary, two flora species of conservation importance (Incense Tree and Luofushan Joint-fir) would be subject to direct impacts. A detailed vegetation survey should be conducted by a qualified ecologist / botanist within the Project Site boundary.							
	 A Transplantation Proposal should be prepared by a qualified ecologist / botanist with detailed findings of the vegetation survey (i.e. number and locations of the affected individuals, assessment of the suitability and / or practicality of the transplantation) and locations of receptor site(s), transplantation methodology, implementation programme of transplantation, post-transplantation monitoring and maintenance programme. The proposal should be submitted to and approved by AFCD prior to commencement of any works (including ground investigation. The approved transplantation works should be supervised by a qualified botanist / horticulturist / Certified Arborist with relevant experience in 							
	transplanting flora species of conservation importance. After transplantation, a 3-year monitoring and maintenance programme							

		Location of the	Implementation	Impl	ementa	tion St	age ⁽¹⁾	Relevant
EIA Ref.	Recommeded Mitigation Measures	Measures	Agent	Des	С	0	Dec	Legislation and Guidelines
	 of the transplanted species should be conducted to ensure the establishment of the transplanted trees. Hoarding or fencing should be erected around the works areas during the construction phase to restrict access, to adjacent habitats supporting flora species of conservation importance, by site workers and to reduce human disturbance. 							
9.13.6- 9.13.8	 Measures to Avoid/ Minimize Habitat Loss to Woodland and Plantation Habitat loss could be avoided in the first instance by retaining existing vegetation wherever possible, particularly mature and semi-mature trees present within the works areas. Any trees retained should be adequately protected during construction phase to promote their health and longevity. Areas which would be temporarily affected by construction activities (i.e. slope works) should be reinstated after completing the construction works. Hoarding or fencing should be erected around the works areas during construction phase to restrict access to natural habitats 	All works areas	CEDD/Contractor	×	~			EIAO-TM
9.13.9-	adjacent to works areas by site workers. Measures to Minimise Disturbance from Construction Activities	All works areas	CEDD/Contractor					EIAO-TM
9.13.12	 Construction dust should be suppressed to avoid and minimize the dust covering leaves of plants that would affect their photosynthesis, and thus their health and growth: 	All WORS aleas	CEDE/Contractor		V			
	- Regular spraying of haul roads.							
	- Proper storage of construction materials.							
	 Covering trucks or transporting wastes in enclosed containers to minimize windblown litter and dust during transportation of waste. 							
	• Noise impact during construction phase should be avoided and minimized to reduce the disturbance to the habitats adjacent to the works areas:							
	 Machines and plant (e.g. trucks) that may be in intermittent use should be shut down between work periods or should be throttled down to a minimum. 							
	- Machines and plants known to emit strong directional noise							

		Location of the	Implementation	Impl	ementa	tion Sta	age ⁽¹⁾	Relevant
EIA Ref.	Recommeded Mitigation Measures	Measures	Agent	Des	С	0	Dec	Legislation and Guidelines
	should, wherever possible, be orientated so that the noise is directed away from the nearby habitats.							
	 Material stockpiles and other structures should be effectively utilized, wherever practicable, in screening noise from on-site construction activities. 							
	- Using Quiet Mechanical Plant (QMP) to limit noise emissions at source.							
	- QMP and other machines and plants (e.g. air compressors, concrete pumps) should be covered by noise enclosure to further reduce noise impact.							
	• Through night-time lighting control during construction phase, glare disturbance to wildlife would be controlled.							
9.13.13	Measures to Minimise Pollution to Watercourses	All works areas	CEDD/Contractor		~			EIAO-TM
	• Good site practices should be adopted to avoid any pollution from entering the watercourses. Practices to minimize surface runoff and to reduce suspended solid levels should be undertaken.							
	 Drainage arrangements should include sediment traps to collect and control construction run-off. 							
	- All works and storage area should be restricted to the site boundary.							
	- General refuse and construction wastes should be collected and disposed of in a timely and appropriate manner.							
	 Regular check of the construction boundary to avoid unmitigated impacts imposed on nearby watercourse. 							
Ecological	Impact (Terrestrial) (Operational Phase)	1				1	1	1
9.13.14	Measures to Minimize Impacts from Noise Barriers	All works areas	CEDD/Contractor			~		EIAO-TM
	 During the operational phase, the road networks and associated noise barriers may result in bird collision and mortality. Mitigation measures such as use of tinted materials and superimposing dark patterns or strips on the barrier, as per EPD / Highways Department requirements would be employed to minimise incidents 							

		Location of the	Implementation	Imp	lementa	ation Sta	age ⁽¹⁾	Relevant
EIA Ref.	Recommeded Mitigation Measures	Measures	Agent	Des	С	0	Dec	Legislation and Guidelines
	of mortality from collision.							
Landscape	e and Visual (Construction Phase)							
10.10.4 (Table 10.9)	All existing trees to be retained shall be carefully protected during construction.	All works areas	CEDD/Contractor	~	~			DEVB TC (W) No.10/2013
10.10.4 (Table 10.9)	Tree Transplantation Detailed transplanting proposal will be submitted to relevant government departments for approval in accordance with ETWB TCW No. 29/2004, DEVB TC (W) No.7/2015 and " Guidelines on Tree Transplanting ",	All works areas	CEDD/Contractor	*	~			ETWB TCW No. 29/2004 DEVB TC (W) No.7/2015 Guidelines on
	GLTMS of DEVB.							Tree Transplanting, GLTMS of DEVB
10.10.4 (Table 10.9)	Erection of decorative screen hoarding for reducing visual impacts	All works areas	CEDD/Contractor		~			EIAO-TM
10.10.4 (Table 10.9)	Measures to avoid / minimize impacts to flora species of conservation importance.	All works areas	CEDD/Contractor	~	~			EIAO-TM
Landscape	e and Visual (Operational Phase)							I
10.10.4 (Table	Compensatory tree planting for loss of existing trees (Compensation for loss of road side amenity)	All works areas	Design and Construction Stage - CEDD	v	~	~		DEVB TC (W) No.7/2015
10.10)			Operational Stage – HyD/LCSD					GEO publication No. 1/2011
10.10.4 (Table	Compensatory woodland planting	All works areas	Design and Construction Stage - CEDD	~	~	~		DEVB TC (W) No.7/2015
10.10)			Operational Stage – HyD/ArchSD					GEO publication No. 1/2011

		Location of the	Implementation	Imp	lementa	ation Sta	age ⁽¹⁾	Relevant
EIA Ref.	Recommeded Mitigation Measures	Measures	Agent	Des	С	0	Dec	Legislation and Guidelines
10.10.4 (Table 10.10)	Compensatory shrub mix planting	All works areas	Design and Construction Stage - CEDD Operational Stage – HyD	~	~	~		DEVB TC (W) No.7/2015 GEO publication No. 1/2011
10.10.4 (Table 10.10)	Hydro-seeding planting with shrub seed mix	All works areas	Design and Construction Stage - CEDD Operational Stage – HyD	~	V	~		DEVB TC (W) No.7/2015 GEO publication No. 1/2011
10.10.4 (Table 10.10)	Tall buffer advance screen tree / shrub / climber planting	All works areas	Design and Construction Stage - CEDD Operational Stage – HyD	V	~	~		DEVB TC (W) No.7/2015 GEO publication No. 1/2011
10.10.4 (Table 10.10)	Planting of road verges, central divider and around structures	All works areas	Design and Construction Stage - CEDD Operational Stage – HyD, LCSD	~	~	~		ETWB(W) No. 2/2004 Subject to ACABAS approval
10.10.4 (Table 10.10)	Reinstate modified watercourse	All works areas	Design and Construction Stage - CEDD Operational Stage - DSD	~	~	~		EIAO-TM
10.10.4 (Table 10.10)	Provision of visually pleasing aesthetic treatment on noise barriers (with climbers provided if space available) and enclosures	All works areas	Design and Construction Stage - CEDD Operational Stage - HyD	~	~	~		ETWB(W) No. 2/2004 Subject to ACABAS approval
10.10.4 (Table 10.10)	Hard Landscape Treatment Carriageway, Structures and Roadside Furniture (for example, pleasing aesthetic finishing of retaining wall)	All works areas	Design and Construction Stage - CEDD	~	~	~		ETWB(W) No. 10/2005 Subject to

		Location of the	Implementation	Imp	lementa	ation St	age ⁽¹⁾	Relevant
EIA Ref.	Recommeded Mitigation Measures	Measures	Agent	Des	С	0	Dec	Legislation and Guidelines
			Operational Stage – HyD/LCSD/ArchSD					ACABAS approval
10.10.4 (Table 10.10)	Planting of toe planters for slope enhancement	All works areas	Design and Construction Stage - CEDD Operational Stage – LCSD	~	~	~		EIAO-TM GEO publication No. 1/2011
10.10.4 (Table 10.10)	Planting of berm planters/ planting strips for slope enhancement	All works areas	Design and Construction Stage - CEDD Operational Stage – HyD	V	~	~		EIAO-TM GEO publication No. 1/2011
Landfill Ga	s Hazard (Construction Phase)	·	·			•	•	·
11.9.2 - 11.9.4	 Contractors shall note the possible presence of landfill gas in the ground (even if it is unlikely) and shall take this into account in the design, construction of the proposed works. A Safety Officer or an appropriately qualified person, trained in the use of gas detection equipment, landfill gas related hazards and the appropriate actions to take in the event of adverse circumstances, shall be present on site throughout the works, in particular, when works are undertaken below ground. The contractor shall take cognizance of the presence of surface water and leachate management system and landfill gas management systems near the proposed works area. The contractor shall take all reasonable care to avoid any damage, loss, injury, interruption or impairment of the integrity of the landfill facilities within the works limits, storage area and across road area. The contractor shall also liaise and seek EPD and their landfill contractor – Hong Kong Landfill Restoration Group Limited (HKLRG) agreement on site arrangement before carrying out the 	landfill consultation zones	CEDD/Contractor		¥	¥		EPD's Landfill Gas Hazard Assessment Guidance Note
11.9.5 - 11.9.11	 proposed work. <u>Safety Measures</u> The contractor shall be aware of, and inform all workers 	Works areas within landfill consultation	CEDD/Contractor		~			EPD's Landfill Gas Hazard
	accordingly, that methane and carbon dioxide is always likely to be	zones						Assessment

		Location of the	Implementation	Impl	ementa	tion Sta	age ⁽¹⁾	Relevant
EIA Ref.	Recommeded Mitigation Measures	Measures	Agent	Des	С	ο	Dec	Legislation and Guidelines
	 present in the soil voids. All personnel working on site and all visitors to the site be informed of the nearby landfill site and the possibility of landfill gas in the vicinity of the proposed works area. Safety warning notices shall be posted. No worker shall be allowed to work alone at any time inside the trenches or joint bays or near to any excavation. At least one other worker shall be available to assist in a rescue in an emergency case. Smoking and naked flames shall be strictly prohibited within the site or confined space if any. 'No Smoking' and 'No Naked Flame' notices shall be posted prominently at the site entrance and other conspicuous locations. All electrical equipment, such as motors and extension cords, shall be intrinsically safe. Adequate safely equipment shall be available at all times. This includes but is not limited to fire extinguishing equipment, breathing apparatus and personal protective equipment. In the event of working inside a confined space is required, sufficient approved resuscitation equipment, breathing apparatus and safety torches shall be available. Persons involved in or supervising such work shall be trained and practiced for the use of such equipment. A permit-to-work system for entry into confined 			Des		0	Dec	Guidance Note Labour Department's Code of Practice for Safety and Health at Work in Confined Space
11.9.12- 11.9.16	 space shall be established by an approved qualified person and consistently enforced. All relevant Ordinances, Legislations, Guidelines and Codes of Practice pertaining to work in confined space must be strictly adhered to. Monitoring The works area shall be monitored periodically during construction for the presence of methane, carbon dioxide and oxygen using gas detection equipment. The gas detection equipment shall be an intrinsically safe portable instrument, appropriately calibrated and capable of measuring the following gases in the ranges indicated below:	Works areas within landfill consultation zones	CEDD/Contractor		×			EPD's Landfill Gas Hazard Assessment Guidance Note

		Location of the	Implementation	Impl	ementa	age ⁽¹⁾	Relevant	
EIA Ref.	Recommeded Mitigation Measures	Measures	Agent	Des	С	ο	Dec	Legislation and Guidelines
	 Carbon dioxide 0 – 100%; and 							
	– Oxygen 0 – 21%.							
	During construction, monitoring of excavations shall be undertaken as follows:							
	• For excavation deeper than 1 m, measurements shall be made:							
	 At the ground surface before excavation commences; 							
	 Immediately before any worker enters an excavation; 							
	 At the beginning of each working day for the entire period the excavation remains open; and 							
	 Periodically through the working day whilst workers are in the excavation. 							
	• For excavation between 300 mm and 1 m deep, measurements shall be made:							
	 Directly after the excavation has been completed; and 							
	 Periodically whilst the excavation remains open. 							
	• For excavation less than 300 mm, monitoring may be omitted at the discretion of the Safety Officer or other appropriate qualified person.							
	• The monitoring frequency and area to be monitored shall be set down prior to commencement of ground works either by the Safety Officer or by an appropriately qualified person.							
	• Monitoring should be undertaken by the Safety Officer or by an appropriately qualified person. The monitoring results shall be recorded and kept on site and shall be readily available at all times for inspection by the relevant authority.							
	 Depending upon the results of measurements, actions will vary. Actions shall be set down by the Safety Officer or other appropriately qualified person prior to commencement of occupancy of the proposed works area. 							

Note:

(1) Des = Design; C = Construction; O = Operation; Dec = Decommissioning



Appendix 4.1

Action and Limit Level



Action and Limit Level

Action and Limit Level for Noise Monitoring

		Limit Level (dB(A))					
Monitoring Station	Action Level	0700-1900 hrs on normal weekdays	0700-2300 hrs on holidays (including Sundays); and 1900-2300 hrs on all days ²	2300-0700 hrs of all days ²			
NMC01		65 / 70 ¹					
NMC02	When one	75					
NMC03	documented complaint is	75	60 / 65 / 70 ³	45 / 50 / 55 ³			
NMC04	received	75					
NMC05		75					

Remark 1: Limit level of NMC01 - Kei Shun Special School reduce to 65 dB (A) during examination periods if any.

Remark 2: Construction noise during restricted hours is under the control of Noise Control Ordinance Limit Level to be selected based on Area Sensitivity Rating.

Remark 3: Limit Level for restricted hour monitoring shall act as reference level only. Investigation would be conducted on CNP compliance if exceedance recorded during restricted hour noise monitoring period.

Baseline Level for Noise Monitoring (For reference and calculation of Construction Noise Levels (CNLs))

Monitoring Station		Baseline Level (dB(A))				
	Action Level	0700-1900 hrs on normal weekdays	0700-2300 hrs on holidays (including Sundays); and 1900- 2300 hrs on all days	2300-0700 hrs of all days		
NMC01		69.3	69.3 69.0			
NMC02	When one	72.0	66.3	68.6		
NMC03	documented complaint is	78.2	77.9	73.8		
NMC04	received	66.6	64.0	62.1		
NMC05		61.8	59.8	57.9		

All the Construction Noise Levels (CNLs) reported in this report were adjusted with the corresponding baseline level (i.e. Measured Leq – Baseline Leq = CNL), in order to facilitate the interpretation of the noise exceedance.



Action and Limit Level for Air Quality Monitoring

Monitoring Locations	1-hour TSP Level inµg/m3		
	Action Level	Limit Level	
NCWBR_AMS-1	284.4	500.0	
NCWBR_AMS-2	282.4	500.0	
NCWBR_AMS-3	287.9	500.0	
NCWBR_AMS-4	281.6	500.0	
NCWBR_AMS-5	270.0	500.0	
LTR_AMS-1	272.1	500.0	
LTR_AMS-2	281.1	500.0	
LTR_AMS-3	285.1	500.0	

Action and Limit Level for Water Monitoring

Monitoring Station	Surface pH			ce DO g/L)	Surf Turbidit			
	Action Limit		Action	Limit	Action	Limit	Action	Limit
	Level	Level	Level	Level	Level	Level	Level	Level
E	-	-	-	-	-	-	-	-
F	Beyond the range	Beyond the range	5.8	5.5	24.4	32.7	17.0	23.8
	of 6.6-8.4	of 6.5-8.5						
Н	-	-	-	-	-	-	-	-
Ι	Beyond the range of 6.6-8.4	Beyond the range of 6.5-8.5	5.5	5.4	206.9	214.2	172.8	201.4

*Remarks:

The value of 1.0mg/L was taken as the value for measurement with suspended solid level of <1.0mg/L for Action and Limit level calculation.

It is recommended that upstream monitoring station (monitoring station E and H) would be taken as control reference for exceedance investigation only. Action and limit level would not be establish using the baseline data.



Appendix 4.2

Copies of Calibration Certificates



Manufacturer Calibration Certificate

The following instrument has been tested and calibrated to the manufacturer specifications. The calibration is traceable in accordance with ISO/IEC 17025 covering all instrument functions.

- Device Type: XL2 Audio and Acoustic Analyzer
- Serial Number: A2A-15269-E0

- Certificate Issued: 19 February 2019
- Certificate Number: 43515-A2A-15269-E0
- Results:

PASSED (for detailed report see next page)

Tested by:

M. Frick

Signature:

Stamp:



Calibration of:	XL2 Audio and Acoustic Analyzer
Serial Number:	A2A-15269-E0
Date:	19 February 2019

Detailed Calibration Test Results: •

					actual	XL2	calibration
		reference	actual	unit	error	tolerance	uncertainty ²
RMS Level @ 1kHz, XLF	R Input	0.1	0.100	V	≤0.1%	±0.5%	±0.10%
		1	0.999	V	-0.1%	±0.5%	±0.09%
		10	9.978	V	-0.2%	±0.5%	±0.09%
Flatness, XLR Input ¹	20 Hz	1	0.995	V	-0.5%	±1.1%	±0.09%
	20 kHz	1	1.003	V	0.3%	±1.1%	±0.09%
Frequency		1000	999.99	Hz	≤0.003%	±0.003%	±0.01%
Residual Noise	XLR		< 2 uV			<2 uV	±0.50%
THD+N @ 0 dBu, 1 kHz,	XLR Input		-100.4	dB		typ100 dB	±0.50%

- °C Test Conditions: Temperature: 23.4 Relative Humidity: 32 %
- Calibration Equipment Used:
- Agilent Multimeter, Typ 34401A, Serial No. MY 5300 4607 Last calibration: 15.08.2018, Next calibration: 15.08.2019 Calibrated by ELCAL to the national standards maintained at Swiss Federal Office of Metrology. SCS 0002
- FX100 Audio Analyzer, Serial No. 10408 Last Calibration: 27.04.2018, Next Calibration: 27.04.2019 Manufacturer calibration based on Agilent 34410, Serial No. MY47014254, Last Calibration: 11.05.2018, Next Calibration: 11.05.2019 which is calibrated by ELCAL to national standards maintained at Swiss Federal Office of Metrology. SCS 002
- ¹ The specified tolerance +/-0.1 dB @ 1V = +/-1.1%
- ² The reported expanded uncertainty is based on a standard uncertainty multiplied by a coverage factor k=2, providing a level of confidence of approximately 95%. The uncertainty evaluation has been carried out in accordance with the regulations of the GUM.



综合試驗 有限公司 SOILS & MATERIALS ENGINEERING CO., LTD. 香港黄竹坑道37號利達中心12樓 12/F., Leader Centre, 37 Wong Chuk Hang Road, Aberdeen, Hong Kong. E-mail: smec@cigismec.com

Tel: (852) 2873 6860 Fax: (852) 2555 7533



CERTIFICATE OF CALIBRATION

Certificate No.:	18CA0529 04		Page	1 of 2
Item tested				
Description: Manufacturer: Type/Model No.: Serial/Equipment No.: Adaptors used:	Sound Level Mete Larson Davis LxT1 0005098 -	r (Type 1)	Microphone PCB 377B02 173736	Preamp PCB PRMLxT1L 042838 -
Item submitted by				
Customer Name: Address of Customer: Request No.: Date of receipt:	Lam Environmenta - - 29-May-2018	al Service Ltd		
Date of test:	01-Jun-2018			
Reference equipment	used in the calib	ration		
Description: Multi function sound calibrator Signal generator	Model: B&K 4226 DS 360	Serial No. 2288444 61227	Expiry Date: 08-Sep-2018 23-Apr-2019	Traceable to: CIGISMEC CEPREI
Ambient conditions				
Temperature: Relative humidity: Air pressure:	21 ± 1 °C 50 ± 10 % 1005 ± 5 hPa			

Test specifications

- 1, The Sound Level Meter has been calibrated in accordance with the requirements as specified in BS 7580: Part 1: 1997 and the lab calibration procedure SMTP004-CA-152.
- 2, The electrical tests were performed using an electrical signal substituted for the microphone which was removed and replaced by an equivalent capacitance within a tolerance of ±20%.
- The acoustic calibration was performed using an B&K 4226 sound calibrator and corrections was applied for the difference between the free-field and pressure responsess of the Sound Level Meter.

Test results

This is to certify that the Sound Level Meter conforms to BS 7580: Part 1: 1997 for the conditions under which the test was performed.

Details of the performed measurements are presented on page 2 of this certificate.

Actual Measurement data are documented on worksheets.

Approved Signatory:

Feng Junqi





Comments: The results reported in this certificate refer to the condition of the instrument on the date of calibration and carry no implication regarding the long-term stability of the instrument.

Date:

© Soils & Materials Engineering Co., Ltd.

Form No.CARP152-1/Issue 1/Rev C/01/02/2007

Hong Kong Accreditation Service (HKAS) has accredited this laboratory (Reg. No. HOKLAS 028) under the Hong Kong Laboratory Accreditation Scheme (HOKLAS) for specific calibration activities as listed in the HOKLAS directory of accredited laboratories. The results shown in this certificate are traceable to the International System of Units (SI) or recognised measurement standards. This certificate shall not be reproduced except in full.



综合試驗 有限公司 SOILS & MATERIALS ENGINEERING CO., LTD. 香港黄竹坑道37號利達中心12樓 12/F., Leader Centre, 37 Wong Chuk Hang Road, Aberdeen, Hong Kong.

Tel: (852) 2873 6860 Fax: (852) 2555 7533



CERTIFICATE OF CALIBRATION

(Continuation Page)

Certificate No.:

18CA0529 04

Website: www.cigismec.com

Page

2 of 2

1, Electrical Tests

E-mail: smec@cigismec.com

The electrical tests were perfomed using an equivalent capacitance substituted for the microphone. The results are given in below with test status and the estimated uncertainties. The "Pass" means the result of the test is inside the tolerances stated in the test specifications. The "-" means the result of test is outside these tolerances.

Test:	Subtest:	Status:	Expanded Uncertanity (dB)	Coverage Factor
Self-generated noise	A	Pass	0.3	
	С	Pass	0.8	2.1
	Lin	Pass	1.6	2.2
Linearity range for Leq	At reference range, Step 5 dB at 4 kHz	Pass	0.3	
	Reference SPL on all other ranges	Pass	0.3	
	2 dB below upper limit of each range	Pass	0.3	
	2 dB above lower limit of each range	Pass	0.3	
Linearity range for SPL	At reference range, Step 5 dB at 4 kHz	Pass	0.3	
Frequency weightings	A	Pass	0.3	
	С	Pass	0.3	
	Lin	Pass	0.3	
Time weightings	Single Burst Fast	Pass	0.3	
	Single Burst Slow	Pass	0.3	
Peak response	Single 100µs rectangular pulse	Pass	0.3	
R.M.S. accuracy	Crest factor of 3	Pass	0.3	
Time weighting I	Single burst 5 ms at 2000 Hz	Pass	0.3	
	Repeated at frequency of 100 Hz	Pass	0.3	
Time averaging	1 ms burst duty factor 1/10 ³ at 4kHz	Pass	0.3	
	1 ms burst duty factor 1/10 ⁴ at 4kHz	Pass	0.3	
Pulse range	Single burst 10 ms at 4 kHz	Pass	0.4	
Sound exposure level	Single burst 10 ms at 4 kHz	Pass	0.4	
Overload indication	SPL	Pass	0.3	
	Leq	Pass	0.4	

2, Acoustic tests

The complete sound level meter was calibrated on the reference range using a B&K 4226 acoustic calibrator with 1000Hz and SPL 94 dB. The sensitivity of the sound level meter was adjusted. The test result at 125 Hz and 8000 Hz are given in below with test status and the estimated uncertainties.

Test:	Subtest	Status	Expanded Uncertanity (dB)	Coverage Factor
Acoustic response	Weighting A at 125 Hz Weighting A at 8000 Hz	Pass Pass	0.3 0.5	

3, Response to associated sound calibrator

N/A

The expanded uncertainties have been calculated in accordance with the ISO Publication "Guide to the expression of uncertainty in measurement", and gives an interval estimated to have a level of confidence of 95%. A coverage factor of 2 is assumed unless explicitly stated.



The standard(s) and equipment used in the calibration are traceable to national or international recognised standards and are calibrated on a schedule to maintain the required accuracy level.

© Soils & Materials Engineering Co., Ltd

Form No CARP152-2/Issue 1/Rev.C/01/02/2007

Hong Kong Accreditation Service (HKAS) has accredited this laboratory (Reg. No. HOKLAS 028) under the Hong Kong Laboratory Accreditation Scheme (HOKLAS) for specific calibration activities as listed in the HOKLAS directory of accredited laboratories. The results shown in this certificate are traceable to the International System of Units (SI) or recognised measurement standards. This certificate shall not be reproduced except in full.

Calibration Certificate

Certificate Number 2018010851 Customer: LAM Environmental Services Ltd 11/F Centre Point 181-185 Gloucester Road

Wanchai, , Hong Kong

Model NumberCAL200Serial Number13098Test ResultsPassInitial ConditionInoperableDescriptionLarson Davis CAL200 Acoustic Calibrator)	Procedure Number Technician Calibration Date Calibration Due	D0001.8386 Scott Montgomery 29 Oct 2018		
		ble	Temperature	23	°C	± 0.3 °C
		Davis CAL200 Acoustic Calibrator	Humidity	34	%RH	± 3 %RH
			Static Pressure	101.2	kPa	±1kPa
		The data is aquired by the insert voltage circuit sensitivity. Data reported in dB re		ne refere	nce mic	crophone's open
Compliance Standards		Compliant to Manufacturer Specification IEC 60942:2017	ns per D0001.8190 and the ANSI S1.40-2006	following	g standa	ards:

Issuing lab certifies that the instrument described above meets or exceeds all specifications as stated in the referenced procedure (unless otherwise noted). It has been calibrated using measurement standards traceable to the SI through the National Institute of Standards and Technology (NIST), or other national measurement institutes, and meets the requirements of ISO/IEC 17025:2005. Test points marked with a ‡ in the uncertainties column do not fall within this laboratory's scope of accreditation.

The quality system is registered to ISO 9001:2008.

This calibration is a direct comparison of the unit under test to the listed reference standards and did not involve any sampling plans to complete. No allowance has been made for the instability of the test device due to use, time, etc. Such allowances would be made by the customer as needed.

The uncertainties were computed in accordance with the ISO Guide to the Expression of Uncertainty in Measurement (GUM). A coverage factor of approximately 2 sigma (k=2) has been applied to the standard uncertainty to express the expanded uncertainty at approximately 95% confidence level.

This report may not be reproduced, except in full, unless permission for the publication of an approved abstract is obtained in writing from the organization issuing this report.

Standards Used						
Description	Cal Date	Cal Due	Cal Standard			
Agilent 34401A DMM	09/06/2018	09/06/2019	001021			
Larson Davis Model 2900 Real Time Analyzer	04/10/2018	04/10/2019	001051			
Microphone Calibration System	03/07/2018	03/07/2019	005446			
1/2" Preamplifier	09/20/2018	09/20/2019	006506			
Larson Davis 1/2" Preamplifier 7-pin LEMO	08/07/2018	08/07/2019	006507			
1/2 inch Microphone - RI - 200V	05/10/2018	05/10/2019	006510			
Pressure Transducer	07/18/2018	07/18/2019	007368			

Larson Davis, a division of PCB Piezotronics, Inc 1681 West 820 North Provo, UT 84601, United States 716-684-0001





10/29/2018 1:43:01PM



徐介 合 試 550 有 限 公 司 SOILS & MATERIALS ENGINEERING CO., LTD. 香港黄竹坑道37號利達中心12樓 12/F., Leader Centre, 37 Wong Chuk Hang Road, Aberdeen, Hong Kong.

E-mail: smec@cigismec.com

Tel: (852) 2873 6860 Fax: (852) 2555 7533



CERTIFICATE OF CALIBRATION

Website: www.cigismec.com

Certificate No.:	18CA1023 02		Page:	1 of	2
Item tested					
Description:	Acoustical Calibra	tor (Class 1)			
Manufacturer:	Larson Davis				
Type/Model No.:	CAL200				
Serial/Equipment No.:	13437				
Adaptors used:	-				
Item submitted by					
Curstomer:	Lam Geotechnics	Ltd.			
Address of Customer:	-				
Request No.:	-				
Date of receipt:	23-Oct-2018				
Date of test:	24-Oct-2018				
Reference equipment	used in the calib	oration			
Description:	Model:	Serial No.	Expiry Date:	Tracea	ble to:
Lab standard microphone	B&K 4180	2412857	20-Apr-2019	SCL	
Preamplifier	B&K 2673	2239857	27-Apr-2019	CEPRE	
Measuring amplifier	B&K 2610	2346941	08-May-2019	CEPRE	
Signal generator	DS 360	33873	24-Apr-2019	CEPRE	
Digital multi-meter	34401A	US36087050	23-Apr-2019	CEPRE	
Audio analyzer	8903B	GB41300350	23-Apr-2019	CEPRE	
Universal counter	53132A	MY40003662	24-Apr-2019	CEPRE	I
Ambient conditions					
Temperature:	20 ± 1 °C				
• • • • • • • •	50 ± 10 %				
Relative humidity:	1005 ± 5 hPa				

Test specifications

- 1, The Sound Calibrator has been calibrated in accordance with the requirements as specified in IEC 60942 1997 Annex B and the lab calibration procedure SMTP004-CA-156.
- 2. The calibrator was tested with its axis vertical facing downwards at the specific frequency using insert voltage technique.
- 3. The results are rounded to the nearest 0.01 dB and 0.1 Hz and have not been corrected for variations from a reference pressure of 1013.25 hectoPascals as the maker's information indicates that the instrument is insensitive to pressure changes.

Test results

This is to certify that the sound calibrator conforms to the requirements of annex B of IEC 60942: 1997 for the conditions under which the test was performed. This does not imply that the sound calibrator meets IEC 60942 under any other conditions.

Details of the performed measurements are presented on page 2 of this certificate.



Feng Junqi

24-Oct-2018 Company Chop:



Comments: The results reported in this confidence refer to the condition of the instrument on the date of calibration and carry no implication regarding the long-term stability of the instrument.

Date:

© Soils & Materials Engineering Co., Ltd.

Form No.CARP156-1/Issue 1/Rev.D/01/03/2007

Hong Kong Accreditation Service (HKAS) has accredited this laboratory (Reg. No. HOKLAS 028) under the Hong Kong Laboratory Accreditation Scheme (HOKLAS) for specific calibration activities as listed in the HOKLAS directory of accredited laboratories. The results shown in this certificate are traceable to the International System of Units (SI) or recognised measurement standards. This certificate shall not be reproduced except in full.



綜合試驗有限公司 SOILS & MATERIALS ENGINEERING CO., LTD.

香 港 黄 竹 坑 道 3 7 號 利 達 中 心 1 2 樓 12/F., Leader Centre, 37 Wong Chuk Hang Road, Aberdeen, Hong Kong. E-mail: smec@cigismec.com Website: www.cigismec.com Tel: (852) 2873 6860 Fax: (852) 2555 7533



CERTIFICATE OF CALIBRATION

(Continuation Page)

Certificate No.:

18CA1023 02

Page: 2 of 2

2 01 2

1, Measured Sound Pressure Level

The output Sound Pressure Level in the calibrator head was measured at the setting and frequency shown using a calibrated laboratory standard microphone and insert voltage technique. The results are given in below with the estimated uncertainties.

Frequency	Output Sound Pressure	Measured Output	Estimated Expanded
Shown	Level Setting	Sound Pressure Level	Uncertainty
_{Hz}	dB	dB	dB
1000	94.00	93.77	0.10

2, Sound Pressure Level Stability - Short Term Fluctuations

The Short Term Fluctuations was determined by measuring the maximum and minimum of the fast weighted DC output of the B&K 2610 measuring amplifier over a 20 second time interval as required in the standard. The Short Term Fluctuation was found to be:

At 1000 Hz	STF = 0.015 dB

Estimated expanded uncertainty

0.005 dB

3, Actual Output Frequency

1

The determination of actual output frequency was made using a B&K 4180 microphone together with a B&K 2673 preamplifier connected to a B&K 2610 measuring amplifier. The AC output of the B&K 2610 was taken to an universal counter which was used to determine the frequency averaged over 20 second of operation as required by the standard. The actual output frequency at 1 KHz was:

At 1000 Hz	Actual Frequency = 1000.2 Hz	
Estimated expanded uncertainty	0.1 Hz	Coverage factor k = 2.2

4, Total Noise and Distortion

For the Total Noise and Distortion measurement, the unfiltered AC output of the B&K 2610 measuring amplifier was connected to an Agilent Type 8903 B distortion analyser. The TND result at 1 KHz was:

At 1000 Hz	TND = 0.5%
Estimated expanded uncertainty	0.7 %

The expanded uncertainties have been calculated in accordance with the ISO Publication "Guide to the expression of uncertainty in measurement", and gives an interval estimated to have a level of confidence of 95%. A coverage factor of 2 is assumed unless explicitly stated.

		- End -	Ana
Calibrated by:	1~7	Checked by:	7 1444
	Fung Chi Yip		Shek Kwong Tat
Date:	24-Oct-2018	Date:	24-Oct-2018

The standard(s) and equipment used in the calibration are traceable to national or international recognised standards and are calibrated on a schedule to maintain the required accuracy level.

© Soils & Materials Engineering Co., Ltd.

Form No.CARP156-2/Issue 1/Rev.C/01/05/2005

Hong Kong Accreditation Service (HKAS) has accredited this laboratory (Reg. No. HOKLAS 028) under the Hong Kong Laboratory Accreditation Scheme (HOKLAS) for specific calibration activities as listed in the HOKLAS directory of accredited laboratories. The results shown in this certificate are traceable to the International System of Units (SI) or recognised measurement standards. This certificate shall not be reproduced except in full.



REPORT NO. PROJECT NAME DATE OF ISSUE	: HK1811054 : PERFORMANCE CHECK / CALIBRATION OF DUST METER : 24/10/2018	
CUSTOMER ADDRESS	:LAM ENVIRONMENTAL SERVICES LTD :11/F, CENTRE POINT, 181-185 GLOUCESTER ROAD, WAN CHAI, HONG KONG	
REPORT NO.	: HK1811054	
PROJECT ITEM NO.	: HK1811054-01	
PERFORMANCE CHECK / CALIBRATED EQUIP	MENT	
TYPE	: AEROSOL MASS MONITOR	
MANUFACTURER	: MET ONE INSTRUMENTS	
MODEL NO.	: AEROCET - 831	
SERIAL NO.	: W15449	
EQUIPMENT NO.	:	
RECEIPT DATE	: 18/10/2018	
PERFORMANCE CHECK / CALIBRATION DATE	: 23/10/2018	

PERFORMANCE CHECK / CALIBRATION Information

CODE	Calibration Parameter	Method Procedure	Reference Method
Dust PC/CAL	Performance Check / Calibration of Dust Meter	CAL003	General Technical Requirements of Environmental Monitoring, Environmental Monitoring & Audit Guidelines for Development Projects in HK

 Notes : 1. This report shall not be reproduced, except in full, without prior approval from Pilot Testing Limited.

 2. Performance Check / Calibration result relates to performance check / calibration item(s) as received.

Approved Signatory

÷

Wong Po Yan Pauline (Assistant Laboratory Manager) Issue Date:

24/10/2018



EQUIPMENT REF NO.

LAST CALIBRATION DATE

REPORT OF PERFORMANCE CHECK / CALIBRA PROJECT NAME DATE OF ISSUE REPORT NO.	:	DN PERFORMANCE CHECK / CALIBRATION OF DUST METER 24/10/2018 HK1811054	
PERFORMANCE CHECK / CALIBRATED EQUIPM	IEN	т	
TYPE	:	AEROSOL MASS MONITOR	
MANUFACTURER	:	MET ONE INSTRUMENTS	
MODEL NO.	:	AEROCET - 831	
SERIAL NO.	:	W15449	
EQUIPMENT NO.	:		
PERFORMANCE CHECK / CALIBRATION DATE	:	23/10/2018	
STANDARD EQUIPMENT	:		
TYPE	:	HIGH VOLUME AIR SAMPLER	
MANUFACTURER	:	TISCH	
MODEL NO.	:	TE-5170	

PTL_HV002

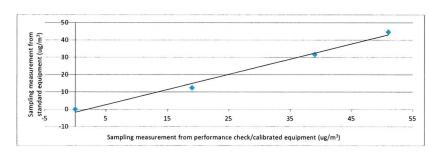
25/7/2018

EQUIPMENT PERFORMANCE CHECK / CALIBRATION RESULTS:

Trial no. in 1-hr period	Time	Mean Temp (°C)	Mean Pressure (hPa)	Concentration in ug/m ³ (Standard equipment) (Y - Axis)	Concentration in ug/m ³ (Performance Check / Calibrated equipment) (X - Axis)
Zero Check ¹	23/10/2018,9:05:00 AM	25.3	1017	0	0
1	23/10/2018,10:20:00 AM	25.3	1017	45	51
2	23/10/2018,11:22:00 AM	25.3	1017	32	39
3	23/10/2018,12:29:00 PM	25.3	1017	12	19

0.8800 23/10/2019

Linear Regression of Y on X Slope (K- factor) Correlation Coefficient Validity of Performance Check / Calibration Record



Notes: 1.

2.

Zero check conducted as per CAL003 SOP and manufacturer's manual as appropriate.

This report shall not be reproduced, except in full, without prior approval from Pilot Testing Limited.

3. Performance Check / Calibration result relates to performance check / calibration item(s) as received.

Operator:	Lau, Natalie	_Signature:	fotieri	_Date:	23/10/2018
Checked by:	Wong Po Yan, Pauline	_Signature:	Junt	_Date:	24/10/2018



REPORT NO. PROJECT NAME DATE OF ISSUE	: HK1810819 : PERFORMANCE CHECK / CALIBRATION OF DUST METER : 16/8/2018
CUSTOMER ADDRESS	: LAM ENVIRONMENTAL SERVICES LTD : 11/F, CENTRE POINT, 181-185 GLOUCESTER ROAD, WAN CHAI, HONG KONG
REPORT NO.	: HK1810819
PROJECT ITEM NO.	: HK1810819-01
PERFORMANCE CHECK / CALIBRATED EQUIP	MENT
TYPE	: AEROSOL MASS MONITOR
MANUFACTURER	: MET ONE INSTRUMENTS
MODEL NO.	: AEROCET - 831
SERIAL NO.	: W16848
EQUIPMENT NO.	:
RECEIPT DATE	: 14/8/2018
PERFORMANCE CHECK / CALIBRATION DATE	: 15/8/2018

PERFORMANCE CHECK / CALIBRATION Information

CODE	Calibration Parameter	Method Procedure	Reference Method
Dust PC/CAL	Performance Check / Calibration of Dust Meter	CAL003	General Technical Requirements of Environmental Monitoring, Environmental Monitoring & Audit Guidelines for Development Projects in HK

Notes : 1. This report shall not be reproduced, except in full, without prior approval from Pilot Testing Limited.

2. Performance Check / Calibration result relates to performance check / calibration item(s) as received.

Wong Po Yan Pauline (Assistant Laboratory Manager) Issue Date:

16/8/2018

Approved Signatory



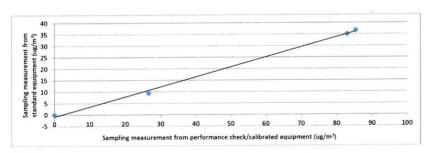
REPORT OF PERFORMANCE CHECK / CALIBRA PROJECT NAME DATE OF ISSUE REPORT NO.	ATIC : :	ON PERFORMANCE CHECK / CALIBRATION OF DUST METER 16/8/2018 HK1810819
PERFORMANCE CHECK / CALIBRATED EQUIPM	AEN	T
TYPE	:	AEROSOL MASS MONITOR
MANUFACTURER	:	MET ONE INSTRUMENTS
MODEL NO.	:	AEROCET - 831
SERIAL NO.	:	W16848
EQUIPMENT NO.	:	
PERFORMANCE CHECK / CALIBRATION DATE	:	15/8/2018
STANDARD EQUIPMENT	:	
TYPE	:	HIGH VOLUME AIR SAMPLER
MANUFACTURER	:	TISCH
MODEL NO.	:	TE-5170
EQUIPMENT REF NO.	:	PTL_HV002
LAST CALIBRATION DATE	:	25/7/2018

EQUIPMENT PERFORMANCE CHECK / CALIBRATION RESULTS:

Trial no. in 1-hr period	Time	Mean Temp (°C)	Mean Pressure (hPa)	Concentration in ug/m ³ (Standard equipment) (Y - Axis)	Concentration in ug/m ³ (Performance Check / Calibrated equipment) (X - Axis)
Zero Check ¹	15/8/2018,9:05:00 AM	28.2	999	0	0
1	15/8/2018,10:20:00 AM	28.2	999	37	85
2	15/8/2018,11:22:00 AM	28.2	999	35	83
3	15/8/2018,12:29:00 PM	28.2	999	9	27

0.4400 0.9988 15/8/2019

Linear Regression of Y on X Slope (K- factor) Correlation Coefficient Validity of Performance Check / Calibration Record



Notes: 1.

Zero check conducted as per CAL003 SOP and manufacturer's manual as appropriate.

This report shall not be reproduced, except in full, without prior approval from Pilot Testing Limited. 2.

Performance Check / Calibration result relates to performance check / calibration item(s) as received. 3.

Operator:	Lau, Natalie	_Signature:	fotier	Date:	15/8/2018
Checked by:	Wong Po Yan, Pauline	_Signature:	port	Date:	16/8/2018



Portable Dust Meter Performance Check Record

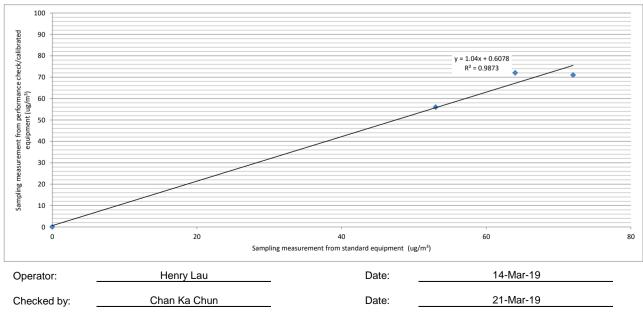
Portable Dust Meter		
Туре	: _	Particulare Monitor
Manufacturer	: _	MET ONE INSTRUMENTS
Model Number	: _	831
Serial Number	: _	R14332
Performance Check Date	: _	27-Feb-19, 14-Mar-19
Standard Equipment		
Туре	: _	High Volume Sampler
Manufacturer	: _	TISCH
Model Number	: _	TE-5170
Equipment Number	: _	HVS018
Last Calibration Date	: _	4-Feb-19

Portable Dust Meter Performance Check Results

Trial no. in 1-hr period	Time	Mean Pressure (hPa)	Mean Temp (°C)	Concentration in ug/m ³ (Standard equipment) (Y - Axis)	Concentration in ug/m ³ (Performance Check / Calibrated equipment) (X - Axis)
Zero Check	27/2/19	1016	24	0	0
1	27/2/19 09:52	1016	24	53	56
2	14/3/19 09:32	1018	22	64	72
3	27/2/19 11:00	1016	24	72	71

* Filter paper weighting was conducted by HOKLAS accredited laboratory.







REPORT NO. PROJECT NAME DATE OF ISSUE	: HK1810826 : PERFORMANCE CHECK / CALIBRATION OF DUST METER : 16/8/2018
CUSTOMER ADDRESS	: LAM ENVIRONMENTAL SERVICES LTD : 11/F, CENTRE POINT, 181-185 GLOUCESTER ROAD, WAN CHAI, HONG KONG
REPORT NO.	: HK1810826
PROJECT ITEM NO.	: HK1810826-01
PERFORMANCE CHECK / CALIBRATED EQUIP	MENT
TYPE	: PARTICULATE MONITOR
MANUFACTURER	: MET ONE INSTRUMENTS
MODEL NO.	: BT 645
SERIAL NO.	: X19295
EQUIPMENT NO.	:
RECEIPT DATE	: 16/8/2018
PERFORMANCE CHECK / CALIBRATION DATE	: 16/8/2018

PERFORMANCE CHECK / CALIBRATION Information

CODE	Calibration Parameter	Method Procedure	Reference Method
Dust PC/CAL	Performance Check / Calibration of Dust Meter	CAL003	General Technical Requirements of Environmental Monitoring, Environmental Monitoring & Audit Guidelines for Development Projects in HK

 Notes : 1. This report shall not be reproduced, except in full, without prior approval from Pilot Testing Limited.

 2. Performance Check / Calibration result relates to performance check / calibration item(s) as received.

Issue Date:

16/8/2018

Approved Signatory

Wong Po Yan Pauline (Assistant Laboratory Manager)

:

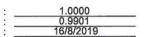


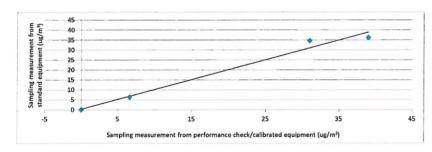
REPORT OF PERFORMANCE CHECK / CALIBRATION							
PROJECT NAME DATE OF ISSUE	:	PERFORMANCE CHECK / CALIBRATION OF DUST METER 16/8/2018					
REPORT NO.		HK1810826					
KEI OKT HO.							
PERFORMANCE CHECK / CALIBRATED EQUIPM	NEN	NT .					
TYPE	:	PARTICULATE MONITOR					
MANUFACTURER	:	MET ONE INSTRUMENTS					
MODEL NO.	;	BT 645					
SERIAL NO.	:	X19295					
EQUIPMENT NO.	:						
PERFORMANCE CHECK / CALIBRATION DATE	:	16/8/2018					
STANDARD EQUIPMENT	:						
TYPE	:	HIGH VOLUME AIR SAMPLER					
MANUFACTURER	:	TISCH					
MODEL NO.	:	TE-5170					
EQUIPMENT REF NO.	:	PTL_HV002					
LAST CALIBRATION DATE	:	25/7/2018					

EQUIPMENT PERFORMANCE CHECK / CALIBRATION RESULTS:

Trial no. in 1-hr period	Time	Mean Temp (°C)	Mean Pressure (hPa)	Concentration in ug/m ³ (Standard equipment) (Y - Axis)	Concentration in ug/m ³ (Performance Check / Calibrated equipment) (X - Axis)
Zero Check ¹	16/8/2018,8:30:00 AM	27.8	1000	0	0
1	16/8/2018,2:16:00 PM	27.8	1000	36	39
2	16/8/2018,3:21:00 PM	27.8	1000	35	31
3	16/8/2018,4:24:00 PM	27.8	1000	6	7

Linear Regression of Y on X Slope (K- factor) Correlation Coefficient Validity of Performance Check / Calibration Record





Notes : 1.

Zero check conducted as per CAL003 SOP and manufacturer's manual as appropriate.

2. This report shall not be reproduced, except in full, without prior approval from Pilot Testing Limited.

3. Performance Check / Calibration result relates to performance check / calibration item(s) as received.

Operator:	Lau, Natalie	_Signature:	fatine	Date:	16/8/2018
Checked by:	Wong Po Yan, Pauline	_Signature:	AM#	_Date:	16/8/2018



REPORT NO. PROJECT NAME DATE OF ISSUE	: HK1810827 : PERFORMANCE CHECK / CALIBRATION OF DUST METER : 16/8/2018
CUSTOMER ADDRESS	: LAM ENVIRONMENTAL SERVICES LTD : 11/F, CENTRE POINT, 181-185 GLOUCESTER ROAD, WAN CHAI, HONG KONG
REPORT NO.	: HK1810827
PROJECT ITEM NO.	: HK1810827-01
PERFORMANCE CHECK / CALIBRATED EQUIP	PMENT
TYPE	: PARTICULATE MONITOR
MANUFACTURER	: MET ONE INSTRUMENTS
MODEL NO.	: BT 645
SERIAL NO.	: X19296
EQUIPMENT NO.	:
RECEIPT DATE	: 16/8/2018
PERFORMANCE CHECK / CALIBRATION DATE	: 16/8/2018

PERFORMANCE CHECK / CALIBRATION Information

CODE	Calibration Parameter	Method Procedure	Reference Method
Dust PC/CAL	Performance Check / Calibration of Dust Meter	CAL003	General Technical Requirements of Environmental Monitoring, Environmental Monitoring & Audit Guidelines for Development Projects in HK

Notes : 1. This report shall not be reproduced, except in full, without prior approval from Pilot Testing Limited.

2. Performance Check / Calibration result relates to performance check / calibration item(s) as received.

Approved Signatory

Wong Po Yan Pauline

:

Wong Po Yan Pauline (Assistant Laboratory Manager) Issue Date:

16/8/2018

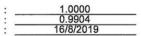


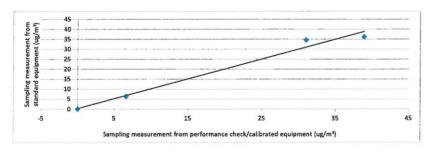
REPORT OF PERFORMANCE CHECK / CALIBRA PROJECT NAME DATE OF ISSUE REPORT NO.	ATIO : :	ON PERFORMANCE CHECK / CALIBRATION OF DUST METER 16/8/2018 HK1810827
PERFORMANCE CHECK / CALIBRATED EQUIPM	NEN	NT
TYPE	:	PARTICULATE MONITOR
MANUFACTURER	1	MET ONE INSTRUMENTS
MODEL NO.	:	BT 645
SERIAL NO.	:	X19296
EQUIPMENT NO.	:	
PERFORMANCE CHECK / CALIBRATION DATE	:	16/8/2018
STANDARD EQUIPMENT	:	Contraction and an and the second second second second second
TYPE	:	HIGH VOLUME AIR SAMPLER
MANUFACTURER	:	TISCH
MODEL NO.	:	TE-5170
EQUIPMENT REF NO.	:	PTL_HV002
LAST CALIBRATION DATE	:	25/7/2018

EQUIPMENT PERFORMANCE CHECK / CALIBRATION RESULTS:

Trial no. in 1-hr period	Time	Mean Temp (°C)	Mean Pressure (hPa)	Concentration in ug/m ³ (Standard equipment) (Y - Axis)	Concentration in ug/m ³ (Performance Check / Calibrated equipment) (X - Axis)
Zero Check ¹	16/8/2018,8:30:00 AM	27.8	1000	0	0
1	16/8/2018,2:16:00 PM	27.8	1000	36	39
2	16/8/2018,3:21:00 PM	27.8	1000	35	31
3	16/8/2018,4:24:00 PM	27.8	1000	6	7

Linear Regression of Y on X Slope (K- factor) Correlation Coefficient Validity of Performance Check / Calibration Record





Notes: 1.

Zero check conducted as per CAL003 SOP and manufacturer's manual as appropriate.

2. This report shall not be reproduced, except in full, without prior approval from Pilot Testing Limited.

3. Performance Check / Calibration result relates to performance check / calibration item(s) as received.

Operator:	Lau, Natalie	_ Signature:	Lotie	Date:	16/8/2018
Checked by:	Wong Po Yan, Pauline	Signature:	DME	Date:	16/8/2018



REPORT NO. PROJECT NAME DATE OF ISSUE	: HK1810828 : PERFORMANCE CHECK / CALIBRATION OF DUST METER : 22/8/2018
CUSTOMER ADDRESS	: LAM ENVIRONMENTAL SERVICES LTD : 11/F, CENTRE POINT, 181-185 GLOUCESTER ROAD, WAN CHAI, HONG KONG
REPORT NO.	: HK1810828
PROJECT ITEM NO.	: HK1810828-01
PERFORMANCE CHECK / CALIBRATED EQUIPM	/ENT
TYPE	: PARTICULATE MONITOR
MANUFACTURER	: MET ONE INSTRUMENTS
MODEL NO.	: BT 645
SERIAL NO.	: X19297
EQUIPMENT NO.	:
RECEIPT DATE	: 16/8/2018
PERFORMANCE CHECK / CALIBRATION DATE	: 17/8/2018

PERFORMANCE CHECK / CALIBRATION Information

CODE	Calibration Parameter	Method Procedure	Reference Method
Dust PC/CAL	Performance Check / Calibration of Dust Meter	CAL003	General Technical Requirements of Environmental Monitoring, Environmental Monitoring & Audit Guidelines for Development Projects in HK

Notes: 1. This report shall not be reproduced, except in full, without prior approval from Pilot Testing Limited.

2. Performance Check / Calibration result relates to performance check / calibration item(s) as received.

Issue Date:

22/8/2018

Approved Signatory

Wong Po Yan Pauline (Assistant Laboratory Manager)



REPORT OF PERFORMANCE CHECK / CALIE PROJECT NAME DATE OF ISSUE REPORT NO.	BRATION PERFORMANCE CHECK / CALIBRATION OF DUST METER 22/8/2018 HK1810828
PERFORMANCE CHECK / CALIBRATED EQU	IPMENT
TYPE	: PARTICULATE MONITOR
MANUFACTURER	: MET ONE INSTRUMENTS
MODEL NO.	: BT 645
SERIAL NO.	: X19297
EQUIPMENT NO.	

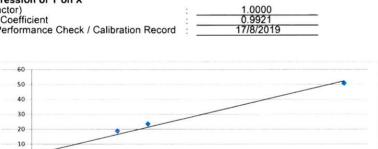
PERFORMANCE CHECK / CALIBRATION DATE	17/8/2018
STANDARD EQUIPMENT	:
TYPE	: HIGH VOLUME AIR SAMPLER
MANUFACTURER	: TISCH
MODEL NO.	: TE-5170
EQUIPMENT REF NO.	: PTL_HV002
LAST CALIBRATION DATE	: 25/7/2018

EQUIPMENT PERFORMANCE CHECK / CALIBRATION RESULTS:

Trial no. in 1-hr period	Time	Mean Temp (°C)	Mean Pressure (hPa)	Concentration in ug/m ³ (Standard equipment) (Y - Axis)	Concentration in ug/m ³ (Performance Check / Calibrated equipment) (X - Axis)
Zero Check ¹	17/8/2018,7:20:00 AM	28	1005	0	0
1	17/8/2018,8:24:00 PM	28	1005	51	51
2	17/8/2018,9:26:00 PM	28	1005	24	19
3	17/8/2018,10:28:00 PM	28	1005	19	14

Linear Regression of Y on X Slope (K- factor) Correlation Coefficient Validity of Performance Check / Calibration Record

5



25

Sampling measurement from performance check/calibrated equipment (ug/m³)

15



measurement from ient (ug/m³)

Sampling r standard

equipr

-5

0

Zero check conducted as per CAL003 SOP and manufacturer's manual as appropriate.

2. This report shall not be reproduced, except in full, without prior approval from Pilot Testing Limited.

3. Performance Check / Calibration result relates to performance check / calibration item(s) as received.

35

Operator:	Lau, Natalie	_Signature:	Jetim	Date:	17/8/2018
Checked by:	Wong Po Yan, Pauline	Signature:	port	Date:	22/8/2018

45

55



Portable Dust Meter Performance Check Record

Portable Dust Meter	
Туре	E Particulare Monitor
Manufacturer	: MET ONE INSTRUMENTS
Model Number	:BT-645
Serial Number	: X19299
Performance Check Date	 : 10-Jan-19
Standard Equipment	

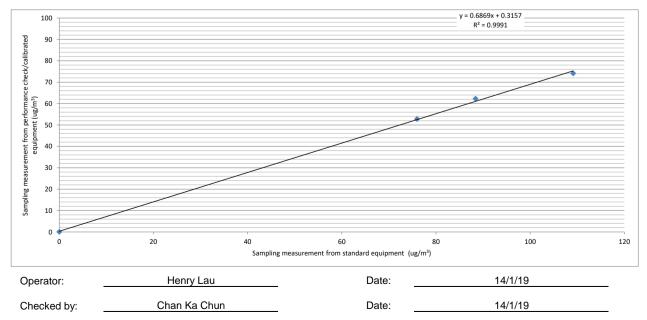
Туре	: High Volume Sampler	
Manufacturer	: TISCH	
Model Number	:	
Equipment Number	: HVS018	
Last Calibration Date	: 4-Dec-18	

Portable Dust Meter Performance Check Results

Trial no. in 1-hr period	Time	Mean Temp (°C)	Mean Pressure (hPa)	Concentration in ug/m ³ (Standard equipment) (Y - Axis)	Concentration in ug/m ³ (Performance Check / Calibrated equipment) (X - Axis)
Zero Check	10/1/19 07:00	19	1020	0	0
1	10/1/19 08:05	19	1020	109	74
2	10/1/19 09:25	19	1020	88	62
3	10/1/19 10:27	19	1020	76	53

* Filter paper weighting was conducted by HOKLAS accredited laboratory.







Portable Dust Meter Performance Check Record

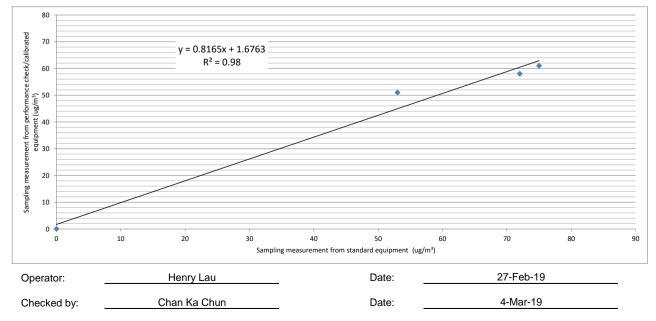
Portable Dust Meter	
Туре	Particulare Monitor
Manufacturer	: MET ONE INSTRUMENTS
Model Number	:BT-645
Serial Number	: R22584
Performance Check Date	: 27-Feb-19
Standard Equipment	
Туре	:High Volume Sampler
Manufacturer	: TISCH
Model Number	:TE-5170
Equipment Number	: <u>HVS018</u>
Last Calibration Date	:4-Dec-18

Portable Dust Meter Performance Check Results

Trial no. in 1-hr period	Time	Mean Pressure (hPa)	Mean Temp (°C)	Concentration in ug/m ³ (Standard equipment) (Y - Axis)	Concentration in ug/m ³ (Performance Check / Calibrated equipment) (X - Axis)
Zero Check	27/2/19	1016	21	0	0
1	27/2/19 08:45	1016	21	75	61
2	27/2/19 09:52	1016	21	53	51
3	27/2/19 11:00	1016	21	72	58

* Filter paper weighting was conducted by HOKLAS accredited laboratory.







Portable Dust Meter Performance Check Record

Portable Dust Meter		
Туре	:	Particulare Monitor
Manufacturer	:	MET ONE INSTRUMENTS
Model Number	: _	BT-645
Serial Number	: _	R22586
Performance Check Date	: _	27-Feb-19, 14-Mar-19
Standard Equipment		
Туре	:	High Volume Sampler
Manufacturer	:	TISCH
Model Number	:	TE-5170
Equipment Number	:	HVS018
Last Calibration Date	:	4-Feb-19

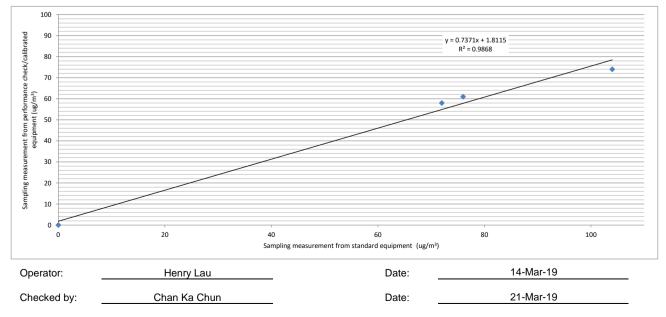
Portable Dust Meter Performance Check Results

				Concentration in ug/m ³	Concentration in ug/m ³
Trial no. in 1-hr period	Time	Mean Pressure (hPa)	Mean Temp (°C)	(Standard equipment)	(Performance Check / Calibrated equipment)
				(Y - Axis)	(X - Axis)
Zero Check	27/2/19	1018	22	0	0
1	27/2/19 11:00	1016	24	72	58
2	27/2/19 08:45	1016	24	76	61
3	14/3/19 08:30	1018	22	104	74

* Filter paper weighting was conducted by HOKLAS accredited laboratory.

Linear Regression of Y on X

Slope (K- factor)	:	1.4000
Correlation Coefficient	:	0.9934
Validity of Performance Check / Calibration Record	:	13/3/2020





REPORT NO. PROJECT NAME DATE OF ISSUE	: HK1810447 : PERFORMANCE CHECK / CALIBRATION OF DUST METER : 13/5/2018
CUSTOMER ADDRESS	: LAM ENVIRONMENTAL SERVICES LTD : 11/F, CENTRE POINT, 181-185 GLOUCESTER ROAD, WAN CHAI, HONG KONG
REPORT NO.	: HK1810447
PROJECT ITEM NO.	: HK1810447-01
PERFORMANCE CHECK / CALIBRATED EQUIP	MENT
TYPE	: AEROSOL MASS MONITOR
MANUFACTURER	: MET ONE INSTRUMENTS
MODEL NO.	: AEROCET - 831
SERIAL NO.	: W14016
EQUIPMENT NO.	:
RECEIPT DATE	: 9/5/2018
PERFORMANCE CHECK / CALIBRATION DATE	: 11/5/2018

PERFORMANCE CHECK / CALIBRATION Information

CODE	Calibration Parameter	Method Procedure	Reference Method
Dust PC/CAL	Performance Check / Calibration of Dust Meter	CAL003	General Technical Requirements of Environmental Monitoring, Environmental Monitoring & Audit Guidelines for Development Projects in HK

Notes: 1. This report shall not be reproduced, except in full, without prior approval from Pilot Testing Limited.

2. Performance Check / Calibration result relates to performance check / calibration item(s) as received.

Approved Signatory

Wong Po Yan Pauline

(Assistant Laboratory Manager)

Issue Date:

13/5/2018



EQUIPMENT REF NO.

LAST CALIBRATION DATE

REPORT OF PERFORMANCE CHECK / CALIBRA PROJECT NAME DATE OF ISSUE REPORT NO.	ION : PERFORMANCE CHECK / CALIBRATION OF DUST METE : 13/5/2018 : HK1810447	ĒR
PERFORMANCE CHECK / CALIBRATED EQUIPM	INT	
TYPE	: AEROSOL MASS MONITOR	
MANUFACTURER	: MET ONE INSTRUMENTS	
MODEL NO.	: AEROCET - 831	
SERIAL NO.	: W14016	
EQUIPMENT NO.		
PERFORMANCE CHECK / CALIBRATION DATE	: 11/5/2018	
STANDARD EQUIPMENT	:	
TYPE	: HIGH VOLUME AIR SAMPLER	
MANUFACTURER	: TISCH	
MODEL NO.	: TE-5170	

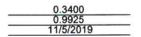
PTL_HV002

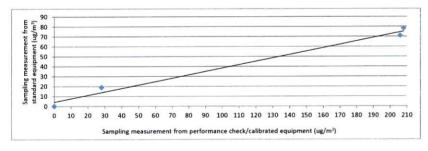
27/4/2018

EQUIPMENT PERFORMANCE CHECK / CALIBRATION RESULTS:

Trial no. in 1-hr period	Time	Mean Temp (°C)	Mean Pressure (hPa)	Concentration in ug/m ³ (Standard equipment) (Y - Axis)	Concentration in ug/m ³ (Performance Check / Calibrated equipment) (X - Axis)
Zero Check ¹	11/5/2018,9:00:00 AM	24	1014	0	0
1	11/5/2018,10:05:00 AM	24	1014	78	208
2	11/5/2018,11:29:00 AM	24	1014	71	206
3	11/5/2018,12:35:00 AM	24	1014	19	28

Linear Regression of Y on X Slope (K- factor) Correlation Coefficient Validity of Performance Check / Calibration Record





Notes: 1.

Zero check conducted as per CAL003 SOP and manufacturer's manual as appropriate.

This report shall not be reproduced, except in full, without prior approval from Pilot Testing Limited. 2.

Performance Check / Calibration result relates to performance check / calibration item(s) as received. 3.

Operator:	MA Ching Him, Jackey	Signature:	2944	Date:	11/5/2018
Checked by:	Wong Po Yan, Pauline	Signature:	Dont	Date:	13/5/2018



ALS Technichem (HK) Pty Ltd 11/F, Chung Shun Knitting Centre 1-3 Wing Yip Street, Kwai Chung N.T., Hong Kong T: +852 2610 1044 | F: +852 2610 2021

REPORT OF EQUIPMENT PERFORMANCE CHECK/CALIBRATION

CONTACT: CHAN KA CHUN CLIENT: LAM ENVIRONMENTAL SERVICES LTD ADDRESS: 11/F CENTRE POINT, 181-185 GLOUCESTER ROAD, WANCHAI, HONG KONG WORK ORDER: HK1911549

SUB-BATCH:0LABORATORY:HONG KONGDATE RECEIVED:18-Mar-2019DATE OF ISSUE:25-Mar-2019

COMMENTS

The performance of the equipment stated in this report is checked with independent reference material and results compared against a calibrated secondary source.

The "Tolerance Limit" quoted is the acceptance criteria applicable for similar equipment used by the ALS Hong Kong laboratory or quoted from relevant international standards.

Scope of Test:Dissolved Oxygen, pH Value, Salinity and TemperatureEquipment Type:Multifunctional MeterBrand Name:YSIModel No.:Professional PlusSerial No.:14E100105

Serial No.:14E100105Equipment No.:--Date of Calibration:22 March, 2019

NOTES

This is the Final Report and supersedes any preliminary report with this batch number.

Results apply to sample(s) as submitted. All pages of this report have been checked and approved for release.

Ma Sin

Mr Chan Siu Ming, Vico Manager - Inorganic

This report may not be reproduced except with prior written approval from ALS Technichem (HK) Pty Ltd.

ALS	

WORK ORDER: HK1911549

SUB-BATCH:0DATE OF ISSUE:25-Mar-2019CLIENT:LAM ENVIRONMENTAL SERVICES LTD

Equipment Type:Multifunctional MeterBrand Name:YSIModel No.:Professional PlusSerial No.:14E100105Equipment No.:--Date of Calibration:22 March, 2019

Date of Next Calibration:

22 June, 2019

PARAMETERS:

Dissolved Oxygen

/gen Method Ref: APHA (21st edition), 4500-O: G

Expected Reading (mg/L)	Displayed Reading (mg/L)	Tolerance (mg/L)
4.92	4.76	-0.16
6.80	6.60	-0.20
8.33	8.30	-0.03
	Tolerance Limit (mg/L)	±0.20

pH Value

Method Ref: APHA (21st edition), 4500H:B

Expected Reading (pH unit)	Displayed Reading (pH unit)	Tolerance (pH unit)
4.0	4.03	+0.03
7.0	7.12	+0.12
10.0	10.17	+0.17
	Tolerance Limit (pH unit)	±0.20

Salinity

Method Ref: APHA (21st edition), 2520B

Expected Reading (ppt)	Displayed Reading (ppt)	Tolerance (%)
0	0.00	
10	10.10	+1.0
20	19.12	-4.4
30	27.23	-9.2
	Tolerance Limit (%)	±10.0

Remark: "Displayed Reading" presents the figures shown on item under calibration / checking regardless of equipment precision or significant figures.

Ma Ling

Mr Chan Siu Ming, Vico Manager - Inorganic

WORK ORDER:	HK1911549			ALS
SUB-BATCH: DATE OF ISSUE: CLIENT:	0 25-Mar-2019 LAM ENVIRONMENTAL SERVICE	es ltd		(,,,
Equipment Type: Brand Name: Model No.: Serial No.: Equipment No.: Date of Calibration:	Multifunctional Meter YSI Professional Plus 14E100105 22 March, 2019	Date of Next Calibration:	22 June, 2019	
PARAMETERS: Temperature	Method Ref: Section 6 of Interna	ational Accreditation New Zealand	Technical	

Method Ref: Section 6 of International Accreditation New Zealand Technical Guide No. 3 Second edition March 2008: Working Thermometer Calibration Procedure

Guide No. 5 Second edition March 2008. Working Thermometer Cambration Procedure.				
Expected Reading (°C)	Displayed Reading (°C)	Tolerance (°C)		
9.5	9.8	+0.3		
23.0	22.8	-0.2		
41.0	40.6	-O.4		
	Tolerance Limit (^o C)	±2.0		

Remark: "Displayed Reading" presents the figures shown on item under calibration / checking regardless of equipment precision or significant figures.

Ma Aij

Mr Chan Siu Ming, Vico Manager - Inorganic



ALS Technichem (HK) Pty Ltd 11/F, Chung Shun Knitting Centre 1-3 Wing Yip Street, Kwai Chung N.T., Hong Kong T: +852 2610 1044 | F: +852 2610 2021

REPORT OF EQUIPMENT PERFORMANCE CHECK/CALIBRATION

CONTACT:	MR CHAN KA CHUN	WORK ORDER:	HK1903364
CLIENT:	LAM ENVIRONMENTAL LTD		
ADDRESS:	11/F, CENTRE POINT, 181 - 185 GLOUCESTER ROAD WAN CHAI	SUB-BATCH: LABORATORY: DATE RECEIVED: DATE OF ISSUE:	0 HONG KONG 21-Jan-2019 30-Jan-2019

COMMENTS

The performance of the equipment stated in this report is checked with independent reference material and results compared against a calibrated secondary source.

The "Tolerance Limit" quoted is the acceptance criteria applicable for similar equipment used by the ALS Hong Kong laboratory or quoted from relevant international standards.

The "Next Calibration Date" is recommended according to best practice principle as practised by the ALS Hong Kong laboratory or quoted from relevant international standards.

Scope of Test:	Dissolved Oxygen, pH Value, Salinity and Temperature
Equipment Type:	Multifunctional Meter
Brand Name:	YSI
Model No.:	Professional Plus
Serial No.:	16J100298
Equipment No.:	
Date of Calibration:	29 January, 2019

<u>NOTES</u>

This is the Final Report and supersedes any preliminary report with this batch number.

Results apply to sample(s) as submitted. All pages of this report have been checked and approved for release.

Ms. Lin Wai Yu Assistant Manager - Inorganic

This report may not be reproduced except with prior written approval from ALS Technichem (HK) Pty Ltd.

WORK ORDER:	HK1903364			ALS
SUB-BATCH: DATE OF ISSUE: CLIENT:	0 30-Jan-2019 LAM ENVIRONMENTAL LTD			
Equipment Type: Brand Name: Model No.: Serial No.: Equipment No.: Date of Calibration:	Multifunctional Meter YSI Professional Plus 16J100298 29 January, 2019	Date of Next Calibration:	29 April, 2019	

PARAMETERS:

Dissolved Oxygen

xygen Method Ref: APHA (21st edition), 4500-O: G

Expected Reading (mg/L)	Displayed Reading (mg/L)	Tolerance (mg/L)
2.38	2.24	-0.14
6.07	6.04	-0.03
8.90	8.92	+0.02
	Tolerance Limit (mg/L)	±0.20

pH Value

Method Ref: APHA (21st edition), 4500H:B

Expected Reading (pH unit)	Displayed Reading (pH unit)	Tolerance (pH unit)	
4.0	4.18	+0.18	
7.0	6.80	-0.20	
10.0	9.81	-0.19	
	Tolerance Limit (pH unit)	±0.20	

Salinity

Method Ref: APHA (21st edition), 2520B

Expected Reading (ppt)	Displayed Reading (ppt)	Tolerance (%)
0	0.00	
10	10.23	+2.3
20	19.76	-1.2
30	29.21	-2.6
	Tolerance Limit (%)	±10.0

Remark: "Displayed Reading" presents the figures shown on item under calibration / checking regardless of equipment precision or significant figures.

1:5

Ms. Lin Wai Yu Assistant Manager - Inorganic

WORK ORDER:	HK1903364		ALS
SUB-BATCH: DATE OF ISSUE: CLIENT:	0 30-Jan-2019 LAM ENVIRONMENTAL LTD		
Equipment Type: Brand Name: Model No.: Serial No.: Equipment No.:	Multifunctional Meter YSI Professional Plus 16J100298 		
Date of Calibration:	29 January, 2019	Date of Next Calibration:	29 April, 2019
PARAMETERS:			
Temperature	Method Ref: Section 6 of Interna	tional Accreditation New Zealand	Technical
	Guide No. 3 Second edition Marc	ch 2008: Working Thermometer Ca	libration Procedure.
	Expected Reading (°C)	Displayed Peading (°C)	$Tolorapco (^{O}C)$

Expected Reading (°C)	Displayed Reading (°C)	Tolerance (°C)
11.0	10.8	-0.2
21.0	22.1	+1.1
38.0	37.5	-0.5
	Tolerance Limit (°C)	±2.0

Remark: "Displayed Reading" presents the figures shown on item under calibration / checking regardless of equipment precision or significant figures.

Ms. Lin Wai Yu Assistant Manager - Inorganic



Information supplied	l by customer:		
CONTACT:	MR. CHAN KA CHUN	JOB REFERENCE NO.:	22777053-C18V5302
CLIENT:	LAM ENVIRONMENTAL SEI	RVICES LTD	
DATE RECEIVED:	18/03/2019		
DATE OF ISSUE:	27/03/2019		
ADDRESS:	11/F, CENTRE POINT, 181-18	5, GLOUCESTER ROAD,	
	WANCHAI, HONG KONG		
PROJECT:			

METHOD OF PERFORMANCE CHECK/ CALIBRATION: Ref: APHA22nd ed 2130B

COMMENTS

It is certified that the item under performance check/calibration has been calibrated/checked by corresponding calibrated equipment in the laboratory.

Maximum Tolerance and calibration frequency stated in the report, unless otherwise stated, the internal acceptance criteria of FT Laboratories Ltd will be followed.

Scope of Test:	Turbidity	
Equipment Type:	Turbidimeter	
Brand Name:	Xin Rui	
Model No.:	WGZ-3B	
Serial No.:	1807063	
Equipment No.:		
Date of Calibration:	22/03/2019	

Remarks:

This is the Final Report. Results apply to sample(s) as submitted. All pages of this report have been checked and approved for release.

Certified By:

HO Lai Sze

Senior Chemist

Issue Date:

27/03/2019

This report may not be reproduced except with prior written approval from FT Laboratories Ltd. Form No.: HG022-002 Rev 0 20190101

Page 1 of 2



WORK ORDER:	22777053-C18V5302
DATE OF ISSUE:	27/03/2019
CLIENT:	LAM ENVIRONMENTAL SERVICES LTD

Equipment Type:	Turbidimeter	
Brand Name:	Xin Rui	
Model No.:	WGZ-3B	
Serial No.:	1807063	
Equipment No.:		
Date of Calibration:	22/03/2019	
Date of next Calibation:	21/06/2019	
Lab ID:	H190085-02	

Parameters:

Turbidity

Method Ref: APHA 22nd ed. 2130B

Expected Reading (NTU)	Display Reading (NTU)	Tolerance	
0	0.00		
4	4.00	0.0%	
10	9.92	-0.8%	
40	39.54	-1.2%	
100	99.08	-0.9%	
400	404	1.1%	
1000	922	-7.8%	
	Tolerance Limit (±)	10%	

Remark: "Displayed Reading" presents the figures shown on item under calibration/checking regardless of equipment precision or significant figures.

This report may not be reproduced except with prior written approval from FT Laboratories Ltd. Form No.: HG022-002 Rev 0 20190101



Information supplied	by customer:		
CONTACT:	MR. CHAN KA CHUN	JOB REFERENCE NO.:	17707052 D321/5/05
CLIENT:	LAM GEOTECHNICS LIMITED	COD REPERCENCE NO	22787053-B23V2602
DATE RECEIVED:			
DATE OF ISSUE:	31/01/2019		
ADDRESS:	11/F, CENTRE POINT, 181-185, GI	OUCESTER ROAD	
	WANCHAI, HONG KONG	Lo COLSTER ROAD,	
PROJECT:			

METHOD OF PERFORMANCE CHECK/ CALIBRATION: Ref: APHA22nd ed 2130B

COMMENTS

It is certified that the item under performance check/calibration has been calibrated/checked by corresponding calibrated equipment in the laboratory.

Maximum Tolerance and calibration frequency stated in the report, unless otherwise stated, the internal acceptance criteria of FT Laboratories Ltd will be followed.

Scope of Test:	Turbidity	
Equipment Type:	Turbidimeter	
Brand Name:	Xin Rui	
Model No.:	WGZ-3B	
Serial No.:	1807079	
Equipment No.:		
Date of Calibration:	31/01/2019	
Remarks:		

Remarks:

This is the Final Report. Results apply to sample(s) as submitted. All pages of this report have been checked and approved for release.

Certified By:

HO Lai Sze

Senior Chemist

Issue Date:

31/01/2019

This report may not be reproduced except with prior written approval from FT Laboratories Ltd. Form No.: HG022-002 Rev 0 20190101

Page 1 of 2



WORK ORDER:	22787053-B23V2602
DATE OF ISSUE:	31/01/2019
CLIENT:	LAM GEOTECHNICS LIMITED

Equipment Type:	Turbidimeter	
Brand Name:	Xin Rui	
Model No.:	WGZ-3B	
Serial No.:	1807079	
Equipment No.:		
Date of Calibration:	31/01/2019	
Date of next Calibation:	30/04/2019	
Lab ID:	H190048-02	

Parameters:

Turbidity

Method Ref: APHA 22nd ed. 2130B

Expected Reading (NTU)	Display Reading (NTU)	Tolerance	
0	0.00		
4	3.94	-1.5%	
10	10.01	0.1%	
40	39.89	-0.3%	
100	98.91	-1.1%	
400	396	-1.0%	
1000	1000	0.0%	
	Tolerance Limit (±)	10%	

Remark: "Displayed Reading" presents the figures shown on item under calibration/checking regardless of equipment precision or significant figures.



REPORT NO. PROJECT NAME DATE OF ISSUE	: HK1811049 : PERFORMANCE CHECK / CALIBRATION OF DUST METER : 24/10/2018						
CUSTOMER ADDRESS	: LAM ENVIRONMENTAL SERVICES LTD : 11/F, CENTRE POINT, 181-185 GLOUCESTER ROAD, WAN CHAI, HONG KONG						
REPORT NO.	: HK1811049						
PROJECT ITEM NO.	: HK1811049-01						
PERFORMANCE CHECK / CALIBRATED EQUIPMENT							
TYPE	: AEROSOL MASS MONITOR						
MANUFACTURER	: MET ONE INSTRUMENTS						
MODEL NO.	: AEROCET - 831						
SERIAL NO.	: W15448						
EQUIPMENT NO.	:						
RECEIPT DATE	: 18/10/2018						
PERFORMANCE CHECK / CALIBRATION DATE	: 18/10/2018						

PERFORMANCE CHECK / CALIBRATION Information

CODE	Calibration Parameter	Method Procedure	Reference Method
Dust PC/CAL	Performance Check / Calibration of Dust Meter	CAL003	General Technical Requirements of Environmental Monitoring, Environmental Monitoring & Audit Guidelines for Development Projects in HK

Notes : 1. This report shall not be reproduced, except in full, without prior approval from Pilot Testing Limited.

2. Performance Check / Calibration result relates to performance check / calibration item(s) as received.

Issue Date:

24/10/2018

Approved Signatory

Wong Po Yan Pauline (Assistant Laboratory Manager)



REPORT OF PERFORMANCE CHECK / CALIBRA PROJECT NAME DATE OF ISSUE REPORT NO.	TIC	DN PERFORMANCE CHECK / CALIBRATION OF DUST METER 24/10/2018 HK1811049				
PERFORMANCE CHECK / CALIBRATED EQUIPMENT						
TYPE	:	AEROSOL MASS MONITOR				
MANUFACTURER		MET ONE INSTRUMENTS				
MODEL NO.	÷	AEROCET - 831				
SERIAL NO.	÷	W15448				
EQUIPMENT NO.	÷					
PERFORMANCE CHECK / CALIBRATION DATE	:	18/10/2018				
STANDARD EQUIPMENT	:					

TYPE	: HIGH VOLUME AIR SAMPLER
MANUFACTURER	: TISCH
MODEL NO.	: TE-5170
EQUIPMENT REF NO.	: PTL_HV002
LAST CALIBRATION DATE	: 25/7/2018

EQUIPMENT PERFORMANCE CHECK / CALIBRATION RESULTS:

Trial no. in 1-hr period	Time	Mean Temp (°C)	Mean Pressure (hPa)	Concentration in ug/m ³ (Standard equipment) (Y - Axis)	Concentration in ug/m ³ (Performance Check / Calibrated equipment) (X - Axis)
Zero Check ¹	18/10/2018,9:05:00 AM	22.5	1015	0	0
1	18/10/2018,2:16:00 PM	22.5	1015	31	44
2	18/10/2018,3:18:00 PM	22.5	1015	30	44
3	18/10/2018,4:21:00 PM	22.5	1015	26	35

0.7000 18/10/2019

Linear Regression of Y on X Slope (K- factor) Correlation Coefficient Validity of Performance Check / Calibration Record

35 0 10 20 30 40 50 0 Sampling measurement from performance check/calibrated equipment (ug/m³)

Notes: 1.

2.

Zero check conducted as per CAL003 SOP and manufacturer's manual as appropriate.

This report shall not be reproduced, except in full, without prior approval from Pilot Testing Limited.

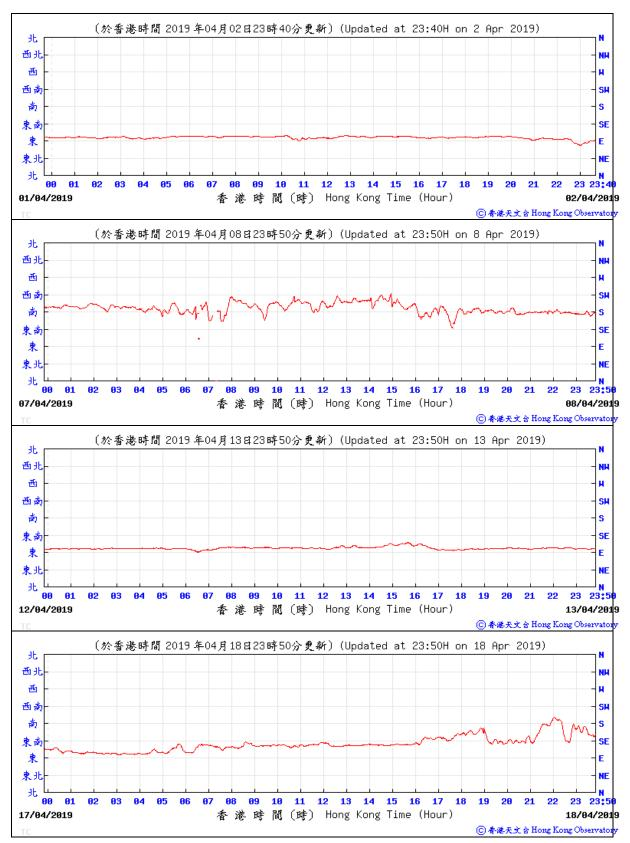
3. Performance Check / Calibration result relates to performance check / calibration item(s) as received.

Operator:	Lau, Natalie	_ Signature:	fotier	Date:	18/10/2018
Checked by:	Wong Po Yan, Pauline	_ Signature:	port	Date:	24/10/2018



Appendix 4.3

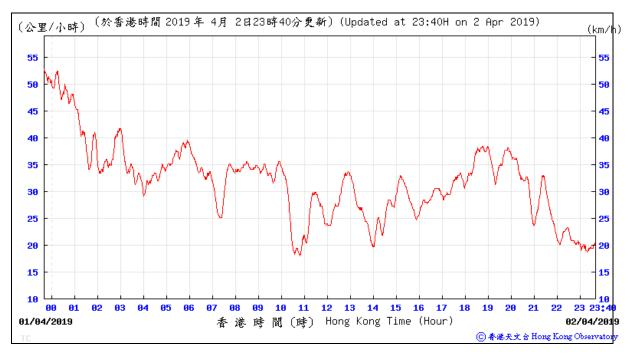
Wind data extracted from HKO Automatic Weather Station

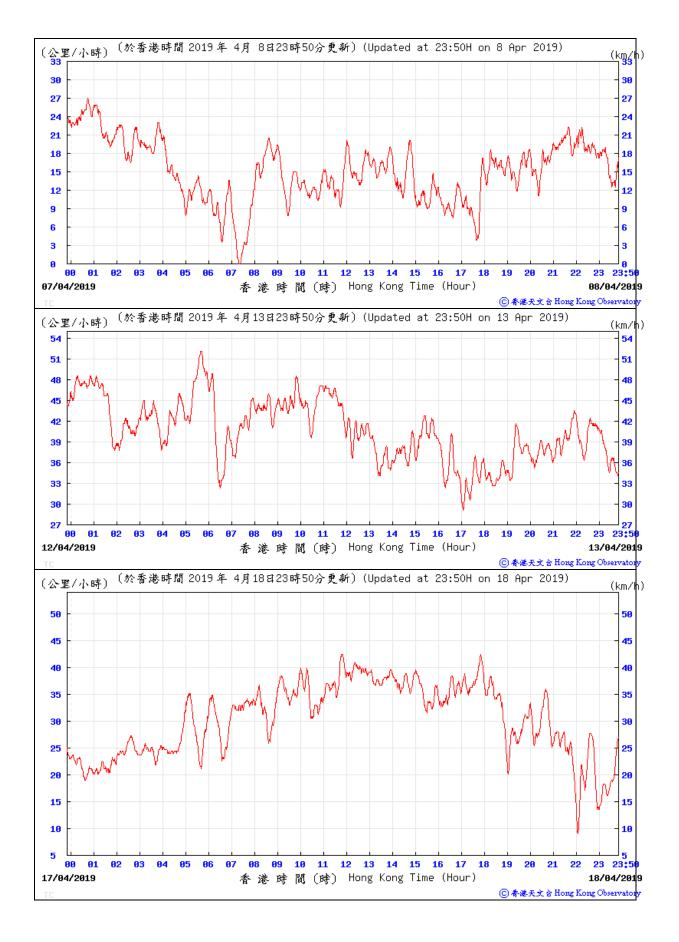


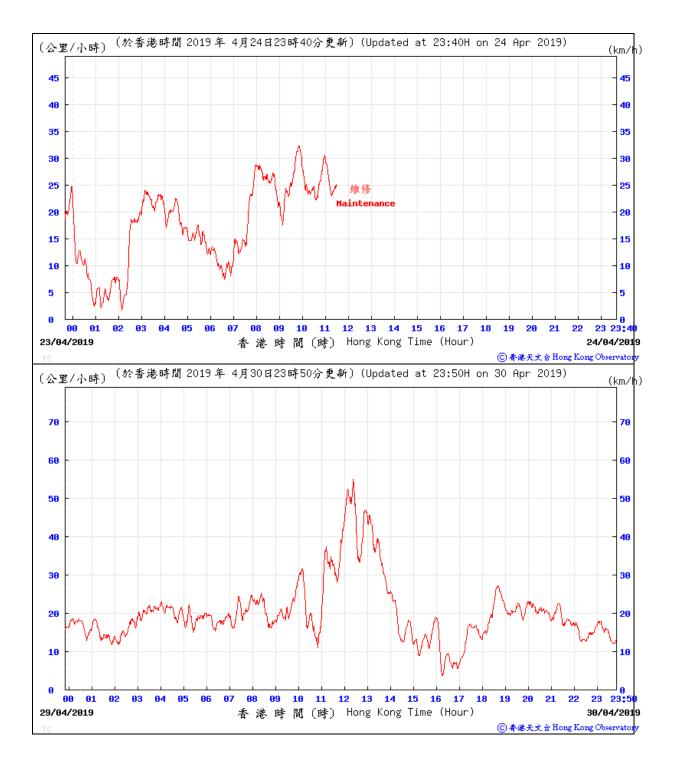
A. Wind Direction extracted from Tate's Cairn HKO Automatic Weather Station



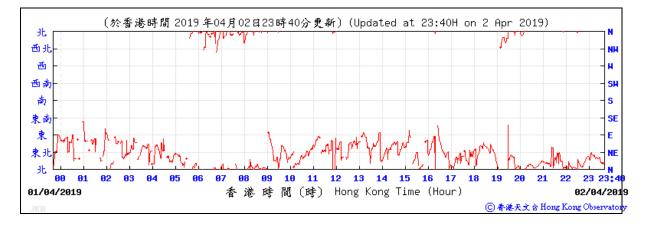
B. Wind Speed extracted from Tate's Cairn HKO Automatic Weather Station

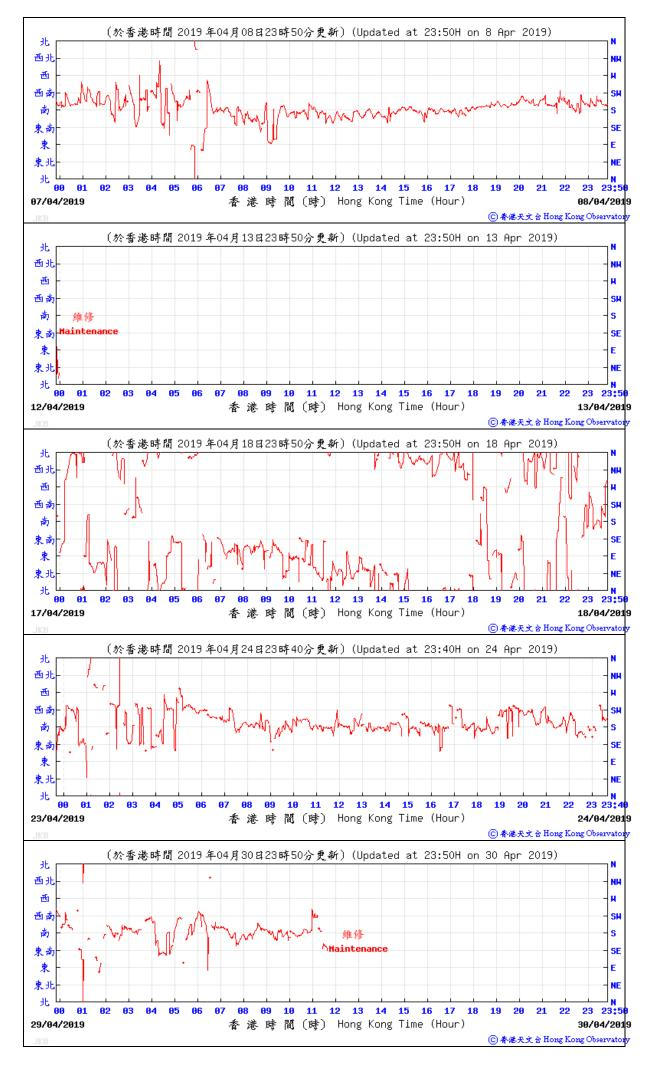


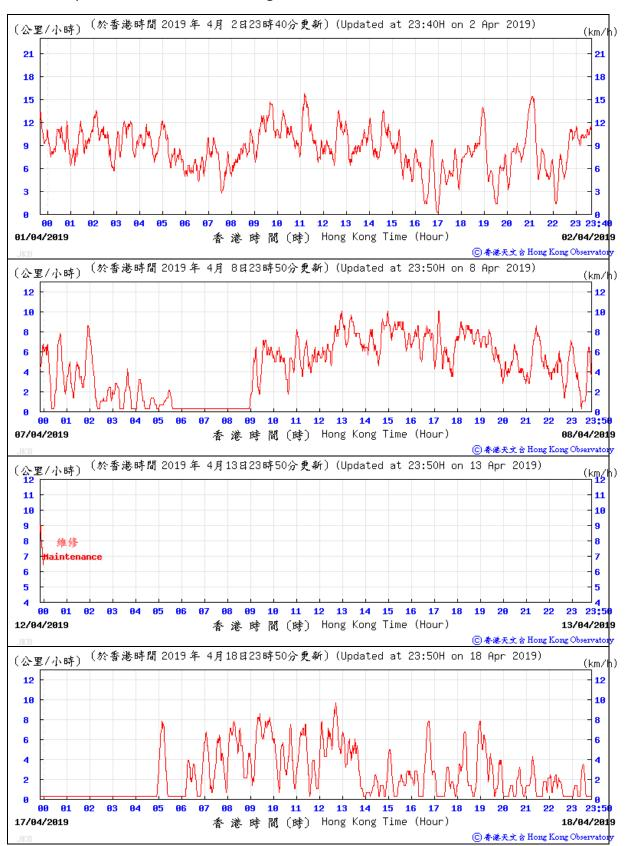




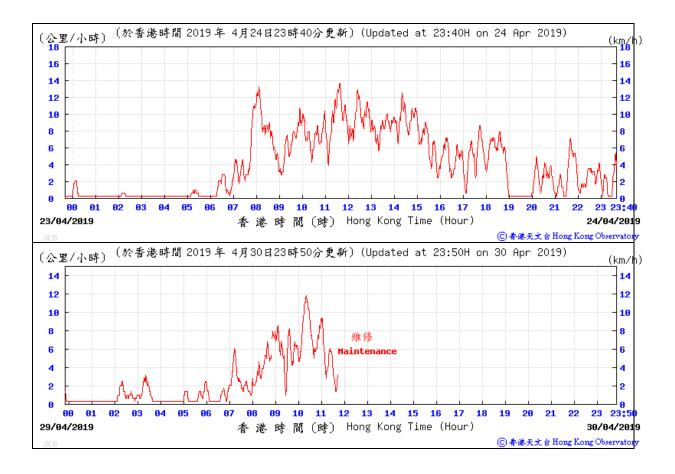
C. Wind Direction extracted from Tseung Kwan O HKO Automatic Weather Station







D. Wind Speed extracted from Tseung Kwan O HKO Automatic Weather Station





Appendix 5.1

Monitoring Schedules for Reporting Month



SERVICE CONTRACT NO. EDO/01/2017 ENVIRONMENTAL TEAM FOR DEVELOPMENT OF ANDERSON ROAD QUARRY SITE - ROAD IMPROVEMENT WORKS Impact Water Quality, Air Quality and Noise Monitoring Schedule

			April 2019)		
Sunday 31-Mar	Monday 01-Apr	Tuesday 02-Apr	Wednesday 03-Apr	Thursday 04-Apr	Friday 05-Apr	Saturday 06-Apr
	WQM	NM AQM	WQM			WQM
07-Apr	08-Apr WQM NM AQM	09-Apr	10-Apr	11-Apr	12-Apr	13-Apr
14-Apr	15-Apr WQM NM		17-Apr WQM NM	18-Apr	19-Apr WQM	20-Apr
21-Apr	22-Apr	WQM	AQM	25-Apr WQM NM	26-Apr	27-Apr WQM
28-Apr	29-Apr WQM	30-Apr NM AQM	01-May	02-May	03-May	04-May

Remark:

1. WQM: Water Quality Monitoring

AQM: Air Quality Monitoring

NM: Noise monitoring is scheduled at the beginning of each week

2. Monitoring Location:	Inland Water	Station	Description
	Channelized nullah across	E	Upstream Control Station
	the project site	F	Downstream Impact Station
	Ma Yau Tong Stream	н	Upstream Control Station
	ina rau rong Stream	1	Downstream Impact Station

3. The interval between 2 sets of monitoring should not be less than 36 hours



SERVICE CONTRACT NO. EDO/01/2017 ENVIRONMENTAL TEAM FOR DEVELOPMENT OF ANDERSON ROAD QUARRY SITE - ROAD IMPROVEMENT WORKS Tentative Impact Water Quality, Air Quality and Noise Monitoring Schedule

Sunday	Monday	Tuesday	May 2019 Wednesday	Thursday	Friday	Saturday
28-Apr		30-Apr	01-May	02-May		
	06-May WQM NM AQM	07-May	08-May WQM	09-May	WQM	AQM
12-May	13-May	14-May WQM NM	15-May	WQM	17-May	18-May WQM
19-May	20-May WQM NM	21-May	WQM	23-May	24-May WQM	25-May
26-May	27-May WQM NM	28-May	29-May WQM AQM	30-May	31-May WQM	01-Jun

Remark:

1. WQM: Water Quality Monitoring

AQM: Air Quality Monitoring

NM: Noise monitoring is scheduled at the beginning of each week

2. Monitoring Location: In

Inland Water	Station	Description				
Channelized nullah	E	Upstream Control Station				
across the project site	F	Downstream Impact Station				
Ma Yau Tong Stream	н	Upstream Control Station				
Ivia rau rong Stream	I	Downstream Impact Station				

3. The interval between 2 sets of monitoring should not be less than 36 hours



Appendix 5.2

Noise Monitoring Results and Graphical Presentations

Day Time (0700 - 1900hrs on normal weekdays)

Location: NMC-01 - G/F, Kei Shun Special School

			Measure	ement Noi	se Level	Average Noise Level	Baseline Level	Construction Noise Level	Limit Level
Date	Weather	Time	Leq	L10	L90	Leq	Leq	Leq	Leq
			Unit:	Unit: dB(A), (5-min)			Unit:	dB(A), (30-min)	
		10:45	71.5	74.8	65.2				
		10:50	69.7	72.2	64.8				
2 Apr 2019	Fine	10:55	72.6	76.0	65.1	70	69.3	62	70
2 Api 2019	1 IIIC	11:00	67.7	70.7	62.5	70	09.5	02	10
		11:05	68.5	70.9	64.6				
		11:10	67.1	70.1	61.7				
		14:11	68.4	70.6	63.6				
		14:16	68.2	69.9	65.8				
8 Apr 2019	Cloudy	14:21	68.1	70.8	63.9	68	69.3	<baseline level<="" td=""><td>70</td></baseline>	70
0 Apr 2013	Cloudy	14:26	68.0	70.7	64.6	00	03.0		10
		14:31	68.3	70.7	64.8				
		14:36	67.6	69.8	64.3				
		14:20	67.2	69.3	63.5				
		14:25	67.4	68.6	62.4	67			
17 Apr 2019	Cloudy	14:30	67.2	68.4	62.4		69.3	<baseline level<="" td=""><td rowspan="3">70</td></baseline>	70
17 Api 2019	Cloudy	14:35	66.9	68.1	62.6				
		14:40	67.1	68.2	63.7				
		14:45	66.8	68.7	62.7				
		14:50	67.7	69.5	64.5				
		14:55	68.1	70.2	63.1				
24 Apr 2019	Fine	15:00	69.1	72.6	64.4	68	69.3	<baseline level<="" td=""><td>70</td></baseline>	70
24 Apr 2013	1 IIIC	15:05	68.1	70.2	63.6	00	03.0		10
		15:10	68.1	70.2	63.4				
		15:15	69.3	72.8	63.6				
		11:25	66.9	70.8	63.5				
		11:30	67.2	70.9	63.4]			
30 Apr 2019	Fine	11:35	67.5	70.5	64.1	67	69.3	<baseline level<="" td=""><td>70</td></baseline>	70
00 Api 2019		11:40	67.8	71.1	63.5	07	03.5		10
		11:45	67.1	71.6	63.6				
		11:50	67.5	71.4	63.8				

Day Time (0700 - 1900hrs on normal weekdays)

Location: NMC-02 - 3/F podium, Shun Lee Disciplined Services Quarters Block 6

			Measure	ement Noi	se Level	Average Noise Level	Baseline Level	Construction Noise Level	Limit Level
Date	Weather	Time	Leq	L10	L90	Leq	Leq	Leq	Leq
			Unit:	dB(A), (5	-min)		Unit:	dB(A), (30-min)	
		10:48	73.4	75.3	69.6				
		10:53	73.4	75.4	69.4				
2 Apr 2019	Fine	10:58	73.5	75.3	69.4	74	72.0	68	75
2 Api 2019	1 IIIC	11:03	73.7	75.6	69.8	74	72.0	00	15
		11:08	73.8	75.9	69.8				
		11:13	73.7	75.8	69.4				
		09:07	73.2	75.8	69.2				
		09:12	73.3	75.3	69.3				
9 Apr 2019	Cloudy	09:17	72.6	74.3	67.6	73	72.0	66	75
5 Api 2015	Cloudy	09:22	73.2	75.8	68.5	75	72.0	00	75
		09:27	72.3	74.3	69.2				
		09:32	73.1	75.3	69.8				
		15:07	72.7	75.1	69.4				
		15:12	72.3	75.4	69.6	73			
17 Apr 2019	Cloudy	15:17	72.8	75.2	68.9		72.0	63	75
17 Apr 2013	Cloudy	15:22	72.5	75.6	69.3				10
		15:27	72.5	75.7	69.4				
		15:32	72.4	75.2	69.3				
		11:25	70.9	73.6	65.0				
		11:30	71.6	74.2	67.0				
25 Apr 2019	Fine	11:35	71.5	74.2	66.8	71	72.0	<baseline level<="" td=""><td>75</td></baseline>	75
207012010	1 110	11:40	71.1	74.0	65.6		72.0		10
		11:45	70.6	73.6	64.8				
		11:50	70.6	73.8	64.6				
		13:05	71.5	74.6	65.2				
		13:10	71.9	74.9	65.3				
30 Apr 2019	Fine	13:15	71.5	74.8	65.0	72	72.0	<baseline level<="" td=""><td>75</td></baseline>	75
2010	1110	13:20	72.1	74.5	65.9	, 2	72.0		,0
		13:25	71.6	74.5	65.4]			
		13:30	71.8	75.2	64.8				

Day Time (0700 - 1900hrs on normal weekdays)

Location: NMC-03 - G/F, Sienna Garden Block 6

			Measure	ement Noi	se Level	Average Noise Level	Baseline Level	Construction Noise Level	Limit Level
Date	Weather	Time	Leq	L10	L90	Leq	Leq	Leq	Leq
			Unit:	Unit: dB(A), (5-min)			Unit:	dB(A), (30-min)	
		09:54	78.0	82.3	62.0				
		09:59	78.1	81.9	60.9				
2 Apr 2019	Fine	10:04	77.0	80.9	62.3	77	78.2	<baseline level<="" td=""><td>75</td></baseline>	75
2 Apr 2013	1 IIIC	10:09	77.9	82.0	61.5		70.2		15
		10:14	75.9	80.2	60.9				
		10:19	76.8	80.6	60.0				
		14:59	78.1	81.2	58.0				
		15:04	76.9	80.5	60.0				
8 Apr 2019	Cloudy	15:09	78.7	83.0	61.8	78	78.2	<baseline level<="" td=""><td>75</td></baseline>	75
071012010	cloudy	15:14	78.3	82.3	58.8	10	10.2		2
		15:19	77.8	81.8	61.4				
		15:24	78.2	82.4	63.1				
		09:50	78.1	83.0	61.5				
		09:55	80.1	83.0	63.0	80			
15 Apr 2019	Cloudy	10:00	79.4	83.0	62.5		78.2	75	75
1071012010	cloudy	10:05	81.4	83.5	60.5				
		10:10	80.5	83.5	61.0				
		10:15	79.3	83.0	62.0				
		14:00	77.1	80.9	68.0				
		14:05	78.9	82.7	59.8				
25 Apr 2019	Fine	14:10	77.0	81.5	61.3	77	78.2	<baseline level<="" td=""><td>75</td></baseline>	75
20747-2010		14:15	75.4	80.0	68.2				10
		14:20	78.0	81.8	59.5				
		14:25	75.7	80.1	59.0				
		10:40	77.9	80.8	61.5				
		10:45	78.4	80.6	62.0				
30 Apr 2019	Fine	10:50	77.7	80.9	63.4	78	78.2	<baseline level<="" td=""><td>75</td></baseline>	75
		10:55	76.5	79.4	61.5				
		11:00	78.9	81.6	62.4]			
		11:05	78.2	81.1	62.9				

Day Time (0700 - 1900hrs on normal weekdays)

Location: NMC-04 - 3/F Podium, Po Tat Estate Tat Kai House

			Measure	ement Noi	se Level	Average Noise Level	Baseline Level	Construction Noise Level	Limit Level
Date	Weather	Time	Leq	L10	L90	Leq	Leq	Leq	Leq
			Unit:	Unit: dB(A), (5-min)			Unit:	dB(A), (30-min)	
		14:06	65.9	67.4	64.1				
		14:11	65.8	67.6	63.6				
2 Apr 2019	Fine	14:16	64.3	65.3	62.9	65	66.6	<baseline level<="" td=""><td>75</td></baseline>	75
2 Api 2019	1 IIIC	14:21	64.7	66.2	63.2	05	00.0		15
		14:26	65.5	66.3	63.7				
		14:31	64.8	66.1	63.3				
		16:23	64.4	65.2	62.6				
		16:28	64.7	65.5	63.0				
8 Apr 2019	Cloudy	16:33	65.8	66.8	63.1	65	66.6	<baseline level<="" td=""><td>75</td></baseline>	75
0 Apr 2013	Cloudy	16:38	64.9	65.1	62.6	00	00.0		13
		16:43	65.2	66.0	63.3				
		16:48	64.7	65.4	62.9				
		16:15	66.6	67.5	64.0	66			
		16:20	66.2	67.3	63.9				
17 Apr 2019	Cloudy	16:25	65.5	66.7	63.1		66.6	<baseline level<="" td=""><td>75</td></baseline>	75
17 Apr 2013	Cloudy	16:30	65.6	66.9	62.8				
		16:35	66.2	66.8	63.2				
		16:40	65.3	66.8	63.3				
		11:30	65.1	68.2	63.0				
		11:35	65.2	66.7	62.1				
24 Apr 2019	Fine	11:40	63.5	64.8	62.1	65	66.6	<baseline level<="" td=""><td>75</td></baseline>	75
24 Apr 2013	1 IIIC	11:45	64.2	65.3	62.7	00	00.0		15
		11:50	63.0	64.5	61.0				
		11:55	68.0	69.2	61.1				
		09:50	64.8	69.8	61.2				
		09:55	64.9	68.6	60.6]			
30 Apr 2019	Fine	10:00	65.4	69.3	60.8	65	66.6	<baseline level<="" td=""><td>75</td></baseline>	75
55 Apr 2010	1 1110	10:05	65.3	70.1	61.1		00.0	<baseline level<="" td=""><td>10</td></baseline>	10
		10:10	65.1	70.5	62.3				
		10:15	64.2	69.6	61.7				

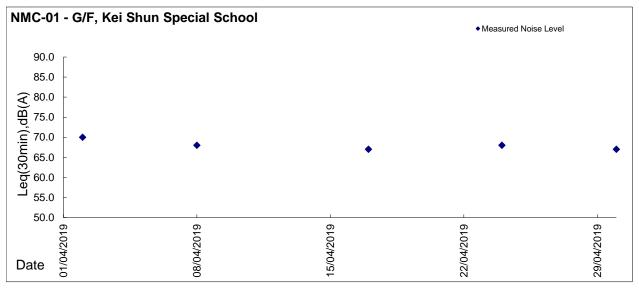
Day Time (0700 - 1900hrs on normal weekdays)

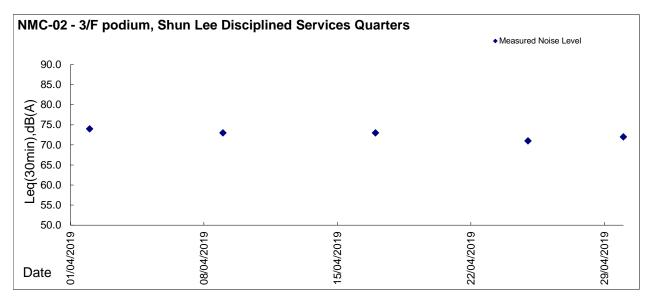
Location: NMC-05 - G/F, Hong Wah Court Block B Yee Hong House

			Measure	ement Noi	se Level	Average Noise Level	Baseline Level	Construction Noise Level	Limit Level
Date	Weather	Time	Leq	L10	L90	Leq	Leq	Leq	Leq
			Unit: dB(A), (5-min)			Unit:			
		14:25	62.3	63.9	59.5				
		14:30	61.8	63.5	59.4				
2 Apr 2019	Fine	14:35	61.8	63.9	59.4	62	61.8	53	75
2 Apr 2013	1 IIIC	14:40	62.8	65.1	59.6	02	01.0	55	15
		14:45	62.5	64.1	59.7				
		14:50	62.9	64.8	59.8				
		10:38	60.8	61.7	58.8				
		10:43	59.8	60.9	58.1				
9 Apr 2019	Fine	10:48	60.8	62.3	58.5	61	61.8	<baseline level<="" td=""><td>75</td></baseline>	75
3 Api 2013	1 IIIC	10:53	60.3	61.6	58.4	01	01.0		2
		10:58	61.6	63.5	58.3				
		11:03	61.9	63.7	58.3				
		17:00	60.3	62.3	58.1				
		17:05	60.1	63.1	57.5	60			
17 Apr 2019	Cloudy	17:10	59.7	62.8	58.2		61.8	<baseline level<="" td=""><td>75</td></baseline>	75
1170012010	cloudy	17:15	59.9	62.7	57.3				
		17:20	60.3	63.5	58.6				
		17:25	60.4	62.9	58.4				
		10:25	62.8	63.1	59.0				
		10:30	60.4	61.6	59.0				
25 Apr 2019	Fine	10:35	59.8	61.0	68.5	61	61.8	<baseline level<="" td=""><td>75</td></baseline>	75
2070012010	1 110	10:40	60.3	61.4	59.4	01	01.0		10
		10:45	60.1	61.9	58.7				
		10:50	60.2	61.5	58.9				
		09:10	60.4	63.8	58.4				
		09:15	60.2	63.7	57.5				
30 Apr 2019	Fine	09:20	59.6	63.4	57.2	60	61.8	<baseline level<="" td=""><td>75</td></baseline>	75
2010	1 110	09:25	60.7	62.9	57.6		01.0		10
		09:30	60.8	63.4	56.8	J l			
		09:35	60.9	64.1	56.9				



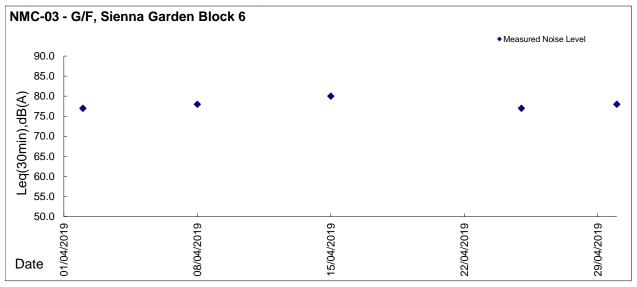
Graphic Presentation of Noise Monitoring Result Day Time (0700 - 1900hrs on normal weekdays)

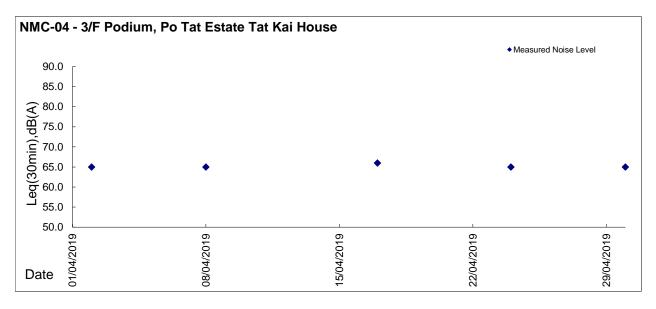






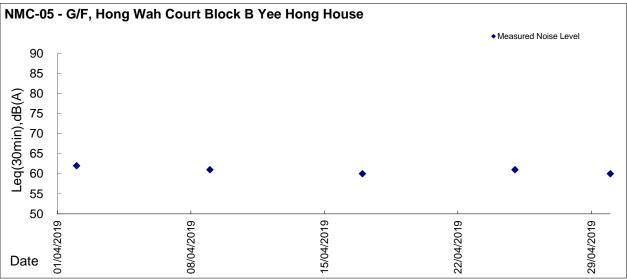
Graphic Presentation of Noise Monitoring Result Day Time (0700 - 1900hrs on normal weekdays)







Graphic Presentation of Noise Monitoring Result Day Time (0700 - 1900hrs on normal weekdays)





Appendix 5.3

Air Quality Monitoring Results and Graphical Presentations

Report on 1-hour TSP monitoring at NCWBR_AMS-1 - Shun Lee Fire Station

Action Level (µg/m3) -	284.4
Limit Level (µg/m3) -	500.0

Date	Weather Condition	Time	Mass Concentration (µg/m3)
02-Apr-19	Fine	8:15	35.5
02-Apr-19	Fine	9:16	17.0
02-Apr-19	Fine	10:17	17.5
08-Apr-19	Fine	9:07	17.8
08-Apr-19	Fine	10:08	17.4
08-Apr-19	Fine	13:00	14.5
13-Apr-19	Cloudy	8:07	40.6
13-Apr-19	Cloudy	9:08	52.4
13-Apr-19	Cloudy	10:09	55.2
18-Apr-19	Cloudy	8:55	21.3
18-Apr-19	Cloudy	9:56	37.0
18-Apr-19	Cloudy	10:57	40.3
24-Apr-19	Cloudy	13:00	22.6
24-Apr-19	Cloudy	14:01	24.1
24-Apr-19	Cloudy	15:02	23.8
30-Apr-19	Cloudy	8:04	47.6
30-Apr-19	Cloudy	9:05	12.0
30-Apr-19	Cloudy	10:06	22.9

Report on 1-hour TSP monitoring at NCWBR_AMS-2 - Shun Lee Estate Lee Hang House

Action Level (µg/m3) -	282.4
Limit Level (µg/m3) -	500.0

Date	Weather Condition	Time	Mass Concentration (µg/m3)
02-Apr-19	Fine	8:08	23.5
02-Apr-19	Fine	9:09	19.4
02-Apr-19	Fine	10:10	19.0
08-Apr-19	Fine	8:06	38.5
08-Apr-19	Fine	9:07	27.0
08-Apr-19	Fine	10:08	23.2
13-Apr-19	Cloudy	8:17	70.9
13-Apr-19	Cloudy	9:18	85.6
13-Apr-19	Cloudy	10:19	98.0
18-Apr-19	Cloudy	8:44	104.8
18-Apr-19	Cloudy	9:45	152.2
18-Apr-19	Cloudy	10:46	184.0
24-Apr-19	Cloudy	9:50	17.3
24-Apr-19	Cloudy	10:51	14.7
24-Apr-19	Cloudy	13:00	15.6
30-Apr-19	Cloudy	8:00	30.4
30-Apr-19	Cloudy	9:01	17.9
30-Apr-19	Cloudy	10:02	16.4

Report on 1-hour TSP monitoring at NCWBR_AMS-3 - Shun Lee Disciplined Services Quarters (Block 6) Action Level (µg/m3) - 287.9 Limit Level (µg/m3) - 500.0

Date	Weather Condition	Time	Mass Concentration (µg/m3)
02-Apr-19	Fine	8:12	26.6
02-Apr-19	Fine	9:13	17.2
02-Apr-19	Fine	10:14	17.6
08-Apr-19	Fine	9:06	21.1
08-Apr-19	Fine	10:07	18.4
08-Apr-19	Fine	13:00	16.9
13-Apr-19	Cloudy	8:15	36.6
13-Apr-19	Cloudy	9:16	21.9
13-Apr-19	Cloudy	10:17	27.3
18-Apr-19	Cloudy	9:06	36.4
18-Apr-19	Cloudy	10:07	27.5
18-Apr-19	Cloudy	13:00	34.2
24-Apr-19	Cloudy	10:43	22.9
24-Apr-19	Cloudy	13:00	23.0
24-Apr-19	Cloudy	14:01	20.6
30-Apr-19	Cloudy	8:00	31.7
30-Apr-19	Cloudy	9:01	20.4
30-Apr-19	Cloudy	10:02	20.5

Report on 1-hour TSP monitoring at NCWBR_AMS-4 - Sienna Garden

Action Level (µg/m3) -	281.6
Limit Level (µg/m3) -	500.0

Date	Weather Condition	Time	Mass Concentration (µg/m3)
02-Apr-19	Fine	9:55	27.5
02-Apr-19	Fine	10:56	29.3
02-Apr-19	Fine	13:10	29.4
08-Apr-19	Fine	8:07	28.4
08-Apr-19	Fine	9:08	18.4
08-Apr-19	Fine	10:09	22.2
13-Apr-19	Cloudy	8:10	22.8
13-Apr-19	Cloudy	9:11	42.1
13-Apr-19	Cloudy	10:12	51.0
18-Apr-19	Cloudy	9:20	57.1
18-Apr-19	Cloudy	10:21	78.3
18-Apr-19	Cloudy	13:00	91.3
24-Apr-19	Cloudy	10:19	14.4
24-Apr-19	Cloudy	13:00	15.1
24-Apr-19	Cloudy	14:01	13.4
30-Apr-19	Cloudy	8:02	32.6
30-Apr-19	Cloudy	9:03	18.4
30-Apr-19	Cloudy	10:04	24.9

Report on 1-hour TSP monitoring at NCWBR_AMS-5 - Shun Chi Court Shun FungHouseAction Level (μg/m3) -Limit Level (μg/m3) -500.0

Date	Weather Condition	Time	Mass Concentration (µg/m3)
02-Apr-19	Fine	8:18	33.3
02-Apr-19	Fine	9:19	29.5
02-Apr-19	Fine	10:20	28.8
08-Apr-19	Fine	9:23	21.4
08-Apr-19	Fine	10:24	11.5
08-Apr-19	Fine	13:00	9.0
13-Apr-19	Cloudy	8:33	151.7
13-Apr-19	Cloudy	9:34	160.6
13-Apr-19	Cloudy	10:35	220.8
18-Apr-19	Cloudy	8:42	32.5
18-Apr-19	Cloudy	9:43	53.3
18-Apr-19	Cloudy	10:44	58.4
24-Apr-19	Cloudy	9:56	12.1
24-Apr-19	Cloudy	10:57	11.4
24-Apr-19	Cloudy	13:00	11.6
30-Apr-19	Cloudy	8:02	28.4
30-Apr-19	Cloudy	9:03	13.5
30-Apr-19	Cloudy	10:04	24.2

Report on 1-hour TSP monitoring at LTR_AMS-1 - St Edward's Catholic Primary School

Action Level (µg/m3) -	272.1
Limit Level (µg/m3) -	500.0

Date	Weather Condition	Time	Mass Concentration (µg/m3)					
02-Apr-19	Fine	9:29	15.4					
02-Apr-19	Fine	10:30	15.6					
02-Apr-19	Fine	13:05	15.8					
08-Apr-19	Fine	10:09	16.2					
08-Apr-19	Fine	13:00	16.4					
08-Apr-19	Fine	14:01	20.3					
13-Apr-19	Cloudy	8:50	44.9					
13-Apr-19	Cloudy	9:51	61.4					
13-Apr-19	Cloudy	10:52	93.8					
18-Apr-19	Cloudy	9:51	25.9					
18-Apr-19	Cloudy	10:52	32.9					
18-Apr-19	Cloudy	13:00	55.1					
24-Apr-19	Cloudy	13:00	49.0					
24-Apr-19	Cloudy	14:01	52.4					
24-Apr-19	Cloudy	15:02	54.8					
30-Apr-19	Cloudy	13:00	78.6					
30-Apr-19	Cloudy	14:01	25.1					
30-Apr-19	Cloudy	15:02	18.8					

Report on 1-hour TSP monitoring at LTR_AMS-2 - Environmental Protection Department's Restored Landfill Site Office Action Level (µg/m3) - 281.1 Limit Level (µg/m3) - 500.0

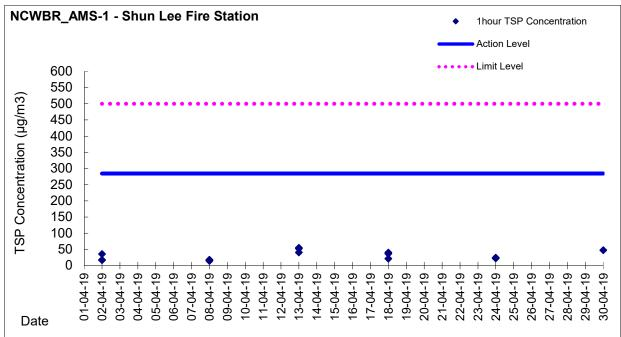
Date	Weather Condition	Time	Mass Concentration (µg/m3)
02-Apr-19	Fine	9:39	25.5
02-Apr-19	Fine	10:40	23.4
02-Apr-19	Fine	13:05	22.3
08-Apr-19	Fine	10:01	33.7
08-Apr-19	Fine	13:00	21.2
08-Apr-19	Fine	14:01	20.9
13-Apr-19	Cloudy	8:41	50.9
13-Apr-19	Cloudy	9:42	74.5
13-Apr-19	Cloudy	10:43	109.3
18-Apr-19	Cloudy	9:50	96.1
18-Apr-19	Cloudy	10:52	116.5
18-Apr-19	Cloudy	13:00	180.2
24-Apr-19	Cloudy	13:00	18.0
24-Apr-19	Cloudy	14:01	18.0
24-Apr-19	Cloudy	15:02	18.8
30-Apr-19	Cloudy	13:00	16.6
30-Apr-19	Cloudy	14:01	25.0
30-Apr-19	Cloudy	15:02	28.4

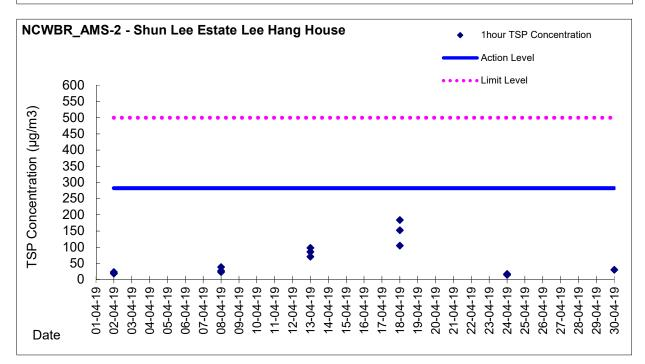
Report on 1-hour TSP monitoring at LTR_AMS-3 - Po Tat Estate Tat Kai House

Action Level (µg/m3) -	285.1
Limit Level (µg/m3) -	500.0

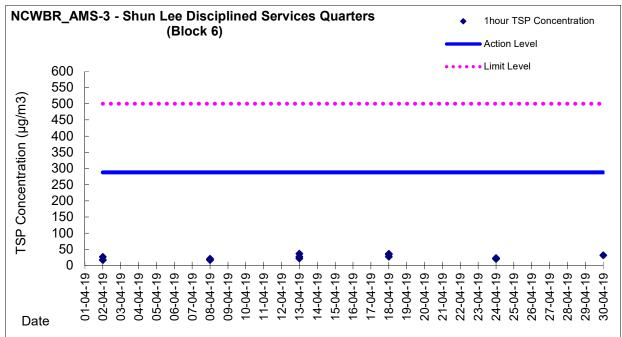
Date	Weather Condition	Time	Mass Concentration (µg/m3)
02-Apr-19	Fine	9:39	20.5
02-Apr-19	Fine	10:40	21.0
02-Apr-19	Fine	13:30	21.3
08-Apr-19	Fine	9:13	13.4
08-Apr-19	Fine	10:14	12.4
08-Apr-19	Fine	13:00	11.3
13-Apr-19	Cloudy	8:11	32.5
13-Apr-19	Cloudy	9:12	62.0
13-Apr-19	Cloudy	10:13	81.1
18-Apr-19	Cloudy	9:28	65.8
18-Apr-19	Cloudy	10:29	86.5
18-Apr-19	Cloudy	13:00	136.1
24-Apr-19	Cloudy	13:00	16.4
24-Apr-19	Cloudy	14:01	18.7
24-Apr-19	Cloudy	15:02	18.1
30-Apr-19	Cloudy	13:00	25.0
30-Apr-19	Cloudy	14:01	29.4
30-Apr-19	Cloudy	15:02	28.6

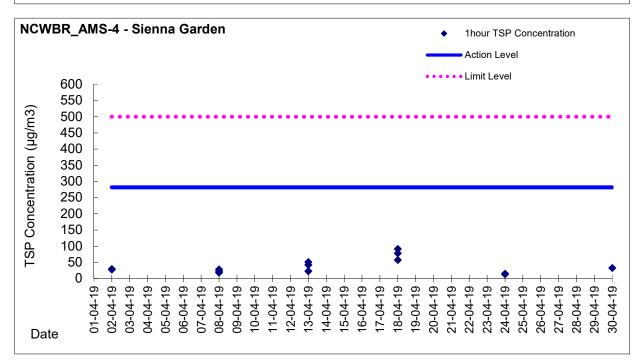




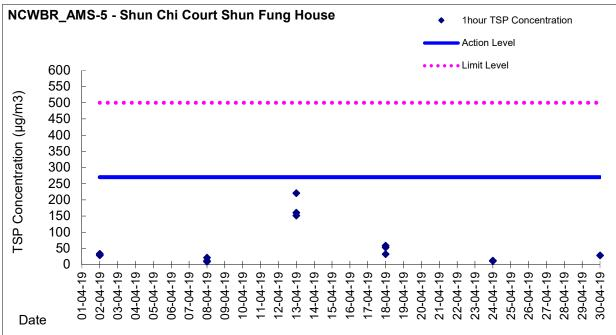


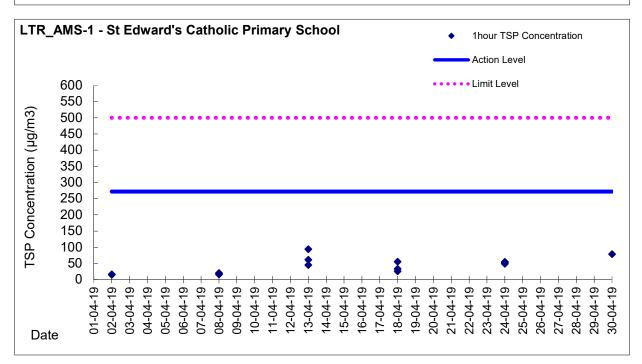




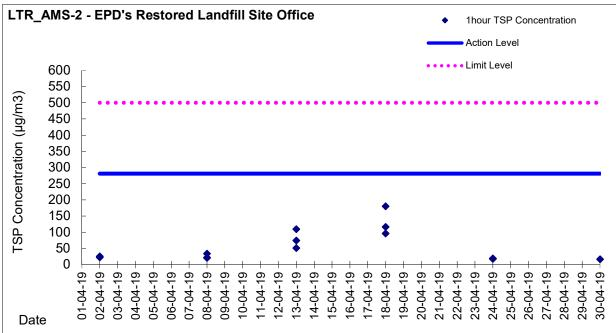


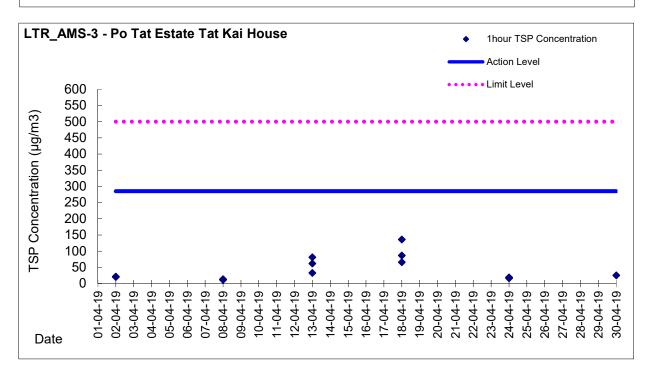














Appendix 5.4

Water Quality Monitoring Results and Graphical Presentations



Date	Time	Weater Condition	Sampling Depth	Wat	er Temp °C	oerature		pH -			Salini ppt	ty	C	O Satur %	ation		DO mg/L			Turbid NTU			ded Solids Ig/L
		Condition	m	Va	Value Average		Va	- Ilue	Average	Va	lue	Average	Va	lue	Average	Va	ilue	Average	Va	alue	Average	Value	Average
01-04-19	-	Cloudy	Surface	-	-	-	-	-	_	-	-	-	-	-	-	-	-	-	-	-	-	-	-
03-04-19	-	Fine	Surface	-	-	-	-	-	-	-	-	-	-	-	-	-	-	-	-	-	-	-	
06-04-19	-	Fine	Surface	-	-	-	-	-	_	-	-	-	-	-	-	-	-	-	-	-	_	-	
08-04-19	-	Fine	Surface	-	-	_	-	-	_	-	-	-	-	-	-	-	-	-	-	-	_	-	
10-04-19	-	Fine	Surface	-	-	-	-	-	-	-	-	-	-	-	-	-	-	-	-	-	_	-	
12-04-19	-	Cloudy	Surface	-	-	-	-	-	-	-	-	-	-	-	-	-	-	-	-	-	-	-	-
15-04-19	9:45 9:47	Cloudy	Surface	21.00 21.10	21.00 21.10	21.05	7.97 7.95	7.97 7.95	8.0	0.60 0.61	0.60	0.61	96.5 96.7	95.8 95.3	96.1	8.56 8.57	8.54 8.44	8.5	12.45 12.40	12.40 12.41	12.4	3.0 2.7	2.9
17-04-19	9:45 9:47	Fine	Surface	22.00 21.90	22.00 21.90	21.95	8.10 8.11	8.10 8.11	8.1	0.04	0.04	0.04	98.6 97.8	98.7 98.4	98.4	8.64 8.56	8.64 8.61	8.6	9.85 9.85	9.86 9.86	9.9	5.2 4.2	4.7
19-04-19	9:50 9:52	Cloudy	Surface	23.10 23.20	23.10 23.20	23.15	8.05 8.05	8.05 8.05	8.1	0.11 0.11	0.11 0.11	0.11	97.0 96.6	97.5 96.9	97.0	8.30 8.25	8.33 8.27	8.3	10.66 10.62	10.64 10.61	10.6	2.4 2.3	- 2.4
23-04-19	10:10 10:17	Fine	Surface	23.80 23.90	23.80 23.90	23.85	8.03 8.04	8.03 8.04	8.0	0.04 0.04	0.04	0.04	101.0 100.2	101.2 100.3	100.7	8.51 8.41	8.53 8.42	8.5	9.75 9.76	9.76 9.78	9.8	2.2 2.1	2.2
25-04-19	13:40 13:42	Fine	Surface	23.90 24.10	23.90 24.10	24.00	6.95 6.95	6.95 6.95	7.0	0.03 0.03	0.03	0.03	99.0 98.7	99.0 98.9	98.9	8.29 8.22	8.29 8.23	8.3	10.46 10.43	10.46 10.41	10.4	3.9 4.0	4.0
27-04-19	10:20 10:22	Cloudy	Surface	23.80 23.90	23.80 23.90	23.85	8.08 8.08	8.08 8.08	8.1	0.07 0.07	0.07	0.07	101.1 99.5	100.5 99.3	100.1	8.53 8.37	8.47 8.35	8.4	8.54 8.47	8.44 8.49	8.5	2.9 2.7	- 2.8
29-04-19	10:10 10:32	Cloudy	Surface	23.60 23.80	23.60 23.80	23.70	7.86 7.83	7.86 7.83	7.8	0.09 0.09	0.09	0.09	99.9 98.8	99.7 98.6	99.3	8.45 8.34	8.42 8.33	8.4	8.88 8.87	8.86 8.94	8.9	2.4 1.8	- 2.1

Remarks:

Single underline denotes exceedance over Action Level.

Double underline denotes exceedance over Limit Level.

Upstream Monitoring Station (Monitoring Station E) would be taken as control reference for exceedance investigation only.



Date	Time	Weater Condition	Sampling Depth	Wat	er Temp	perature		pН			Salinit ppt	ty	C	O Satur %	ation		DO mg/L		Turbidity			Suspended Solids mg/L	
		Condition	m	Va	lue	Average	Va	lue -	Average	Va	lue ppi	Average	Va	lue	Average	Va	lue	Average	Va	alue	Average	Value	Average
01-04-19	10:45	Cloudy	Surface	19.90	19.90	19.90	7.98	7.98	8.0	0.45	0.45	0.46	104.3	103.9	102.88	9.46	9.42	9.3	3.88	3.98	3.9	1.7	- 1.7
	10:47			19.90	19.90		7.96	7.96		0.46	0.46		101.7	101.6		9.12	9.12		3.98	3.92		1.7	
03-04-19	9:30	Fine	Surface	21.00	21.00	21.10	8.03	8.03	8.0	0.54	0.54	0.55	105.1	104.9	104.53	9.32	9.30	9.3	3.45	3.44	3.4	1.5	1.7
	9:32			21.20	21.20			8.05		0.55	0.55		104.5	103.6		9.26	9.18		3.44	3.44		1.8	
06-04-19	9:18	Fine	Surface	22.60	22.60	22.55	7.89	7.89	7.8	0.14	0.14	0.14	84.5	85.5	85.65	7.33	7.42	7.4	2.69	2.69	2.7	1.4	1.7
	9:20			22.50	22.50		7.61	7.61		0.14	0.14		86.4	86.2		7.50	7.49		2.69	2.69		1.9	
08-04-19	11:25	Fine	Surface	23.40	23.40	23.40 23.60	7.74	7.74	7.7	0.15	0.15	0.15	90.2	88.2	89.8	7.60	7.39	7.5	6.51	6.51	6.5	1.7	1.8
00-04-19	11:27	Fille	Sunace	23.80	23.80	23.00	7.65	7.65	1.1	0.15	0.15	0.15	89.6	91.0	09.0	7.54	7.66	7.5	6.50	6.51	0.5	1.9	1.0
10-04-19	13:50	Fine	Surface	24.80	24.80	24.90	7.08	7.08	7.1	0.15	0.15	0.15	88.4	87.5	87.6	7.32	7.24	7.2	5.09	5.04	5.0	2.3	2.4
10-04-19	13:52	Fille	Sunace	25.00	25.00	24.90	7.08	7.08		0.15	0.15		87.9	86.7	87.0	7.27	7.16	1.2	5.01	4.97		2.4	2.4
12-04-19	13:30	Cloudy	Surface	21.60	21.60	21.60	7.69	7.69	7.7 0	0.16	0.16	0.16	94.5 94.9 94.2 94.7	94.9	94.6	8.31	8.37	8.3	49.45	49.45	49.5	43.1	<u>41.1</u>
12-04-19	13:32	Cibudy	Sunace	21.60	21.60	21.00	7.68	7.68		0.16	0.16	0.10		94.0	8.35	8.35	0.5	49.57	49.60		39.0	<u>41.1</u>	
15-04-19	9:50	Cloudy	Surface	20.80	20.80	20.85	7.86	7.86	7.9	0.13	0.13	0.13	95.0	94.7	94.4	8.49	8.46	8.4	5.08	4.99	5.0	3.5	3.7
15-04-19	9:52	Cibudy	Sunace	20.90	20.90	20.05	7.86	7.86	1.5	0.13	0.13	0.15	93.9	93.9 94.1		8.39	8.40		4.95	4.99	0.0	3.8	. 3.7
17-04-19	9:40	Fine	Surface	22.10	22.10	22.20	8.24	8.24	8.2	0.27	0.27		99.4	99.4	99.5	8.63	8.63	8.6	5.17	5.19	5.2 -	2.4	2.8
17-04-19	9:42	Fine	Surface	22.30	22.30	22.20	8.23	8.23	0.2	0.28	0.28	0.28	99.4	99.9	99.5	8.63	8.66	0.0	5.20	5.24		3.2	2.0
19-04-19	9:40	Cloudy	Surface	23.10	23.10	23.25	8.24	8.24	8.2	0.45	0.45	0.46	99.6	99.7	99.7	8.45	8.47	8.5	3.93	3.89	3.9	1.3	1.3
19-04-19	9:42	Cloudy	Surface	23.40	23.40	23.25	8.23	8.23	0.2	0.47	0.47	0.40	99.8	99.8	99.7	8.46	8.47	0.0	3.87	3.87	3.9	1.2	1.3
23-04-19	10:20	Fine	Surface	23.70	23.70	23.65	7.40	7.40	7.4	0.05	0.05	0.05	97.9	98.5	98.0	8.29	8.34	8.3	4.86	4.88	4.9	2.2	2.2
23-04-19	10:22	Fine	Surface	23.60	23.60	23.00	7.44	7.44	- 7.4	0.05	0.05	0.05	97.8	97.6	98.0	8.28	8.25	8.3	4.88	4.86	4.9	2.2	2.2
05.04.40	13:50	Fire	Ourfaire	24.90	24.90	05.00	6.99	6.99	7.0	0.05	0.05	0.05	100.5	100.8	100.0	8.29	8.32	0.0	5.37	5.36	5.4	1.6	10
25-04-19	13:52	Fine	Surface	25.10	25.10	25.00	7.00		- 7.0	0.05	0.05	0.05	100.0	99.9	100.3	8.23	8.22	8.3	5.35	5.36	5.4	1.6	- 1.6
27-04-19	10:25	Cloudy	Surface	23.50	23.50	23.50	7.61	7.61	7.6	0.07	0.07	0.08	97.8	97.5	07.6	8.32	8.28	8.3	4.69	4.72	4.7	1.8	1.8
27-04-19	10:27	Cioudy	Sunace	23.50	23.50	23.00	7.61	7.61	0.1	0.08	0.08	0.00	97.7	97.4	97.6	8.27	8.25	8.3	4.62	4.73		1.7	1.0
20.04.10	10:45	Claude	Surface	23.60	23.60	22.80	7.22	7.22	7.0	0.07	0.07	0.07	97.0	96.9	07.0	8.17	8.16		9.30	9.35	0.2	3.6	4.1
29-04-19	10:47	Cloudy	Surface	24.00	24.00	23.80	7.19	7.19	7.2	0.07	0.07	0.07	96.8	97.1	97.0	8.16	8.17	8.2	9.35	9.34	9.3	4.5	- 4.1

Remarks: Single underline denotes exceedance over Action Level. Double underline denotes exceedance over Limit Level.

am

Water Monitoring Result at Monitoring Station H - Ma Yau Tong Stream (Upstream Control Station)

Date	Time	Weater Condition	Sampling Depth m	Water Temperatur		erature	рН			Salinity		у	DO Saturation			DO			Turbidity			Suspended Solids	
				Va	lue l	Average	Va	- ilue	Average	Va	ppt ilue	Average	Va	% alue	Average	Va	mg/L lue	Average	Va	NTU alue	Average	mg Value	g/L Average
01-04-19	13:25	Cloudy	Surface	20.40	20.40	20.55	7.70	7.70	7.7	0.94	0.94	0.94	104.0 102.3	104.0	103.2	9.29	9.29	9.2	13.35	13.30	13.3	8.1	8.1
	13:27			20.70	20.70		7.70	7.70		0.94	0.94			102.3		9.15	9.14		13.25	13.27		8.0	
03-04-19 9:55 9:57	9:55	Fine	Surface	21.10	21.10	21.20	7.66	7.66	7.7	0.98	0.98	0.99	97.8	97.6	96.6	9.32	9.30	9.3	14.15	14.16	14.2	7.9	7.7
	9:57			21.30	21.30		7.66	7.66		0.99	0.99		95.7	95.2		9.26	9.18		14.17	14.17		7.5	
06-04-19 -	16:20	Fine	Surface	25.30	25.30	25.70	7.55	7.55	- 7.5	1.59	1.59	1.59	92.7	92.4	92.4	7.46	7.43	7.4	9.73	9.71	9.7	5.6	6.1
	16:22			26.10	26.10		7.52	7.52		1.59	1.59		91.9	92.5		7.39	7.44		9.71	9.71		6.5	
08-04-19	10:50	Fine	Surface	23.90	23.90	24.00	7.07	7.07	7.0	1.34	1.34	1.34 8	81.8	81.5	80.8	6.82	6.79	6.7	8.97	9.06	9.0	3.1	3.3
	10:52		Gunace	24.10	24.10	24.00	7.00	7.00		1.34	1.34		80.7	79.0		6.73	6.58	0.1	9.05	9.10		3.4	0.0
10-04-19	11:40	Fine	Surface	26.10	26.10	26.15	7.53	7.53	7.5	0.81	0.81	0.81	83.4	84.6	84.2	6.73	6.82	6.8	177.2	177.2	176.3	218.0	211.5
	11:42			26.20	26.20		7.54	7.54		0.81	0.81		85.0	83.9		6.85	6.76		176.3	174.3		205.0	
12-04-19	11:15	Cloudy	Surface	22.00	22.00	22.00	7.61	7.61	7.6	0.72	0.72	0.72	88.0	87.8	87.8	7.67	7.65	7.7	11.69	11.68	11.7	6.0	6.5
	11:17			22.00	22.00		7.59	7.59		0.72	0.72	-	87.7	87.8		7.65	7.64		11.74	11.76		6.9	
15-04-19	10:50	Cloudy	Surface	21.30	21.30	21.35	7.50	7.50	7.5	0.74	0.74	0.74	96.4	96.5	95.6	8.46	8.41	8.4	19.87	19.85	19.9	15.0	15.1
	10:52			21.40	21.40		7.50	7.50		0.74	0.74	-	95.0	94.6		8.36	8.33		19.84	19.84		15.1	
17-04-19	10:15	Fine	Surface	22.50	22.50	22.60	7.48	7.48	7.5	0.89	0.89	0.89	95.5	95.2	95.2	8.21	8.17	8.2	11.04	11.05	11.0	8.4	8.0
	10:17			22.70	22.70		7.49	7.49		0.89	0.89		95.2	95.0		8.17	8.15		11.05	11.04		7.6	
19-04-19	10:35	Cloudy	Surface	23.70	23.70	23.85	7.65	7.65	- 7.7	0.43	0.43	0.43	98.7	98.6	- 98.4	8.30	8.29	8.3	35.17	35.18	35.2	24.7	24.9
	10:37			24.00	24.00		7.65	7.65		0.43	0.43		98.8	97.5		8.30	8.21		35.16	35.16		25.0	
23-04-19	9:35	Fine	Surface	24.00	24.00	24.10	7.77	7.77	- 7.8	0.35	0.35	- 0.35	96.2	96.3	96.3	8.07	8.07	8.1	11.43	11.46	11.5	9.9	10.1
	9:37			24.20	24.20		7.78	7.78		0.35	0.35		96.3	96.5		8.06	8.05		11.45	11.46		10.2	
25-04-19	11:05	Fine	Surface	26.00	26.00	26.15	7.70	7.70	7.7	0.59	0.59	- 0.59	95.6	95.6	94.9	7.65	7.65	7.6	5.69	5.77	5.7	4.1	4.2
	11:07			26.30	26.30		7.71 7.7	7.71		0.59	0.59		94.2	94.3		7.64	7.64		5.76	5.71		4.2	
27-04-19	9:50	Cloudy	Surface	23.90	23.90	24.00	8.11	8.11	- 8.1	0.62	0.62	0.63	90.4	89.8	90.6	7.57	7.52	7.6	4.38	4.35	4.4	2.8	3.0
	9:52	,		24.10	24.10		8.10 8	8.10		0.63	0.63		90.9	91.4		7.60	7.68		4.38	4.35		3.1	
29-04-19	13:50	Cloudy	Surface	26.00	26.00	26.10	7.21	7.21	7.2	0.64	0.64	0.64	97.4	96.3	96.2	7.85	7.76	7.7	5.27	5.28	5.3	3.3	3.2
20-04-10	13:52	Cidudy		26.20	26.20		7.24	7.24		0.64	0.64	0.04	95.5	95.7		7.68	7.69		5.29	5.25	5.5	3.0	3.2

Remarks:

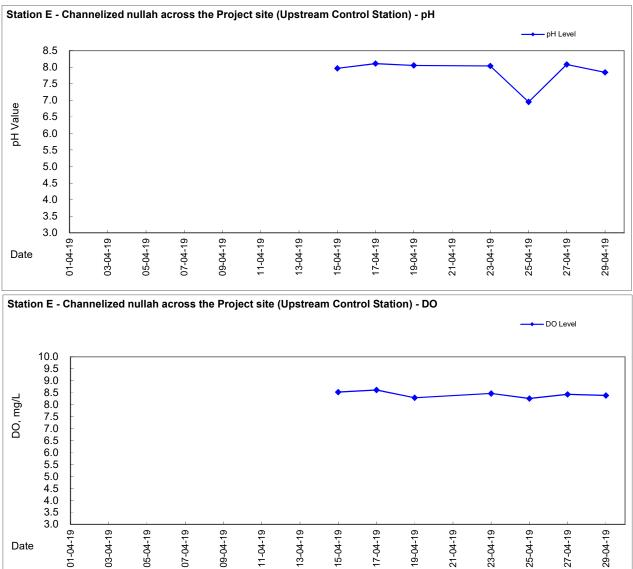
Single underline denotes exceedance over Action Level. Double underline denotes exceedance over Limit Level. Upstream Monitoring Station (Monitoring Station H) would be taken as control reference for exceedance investigation only.



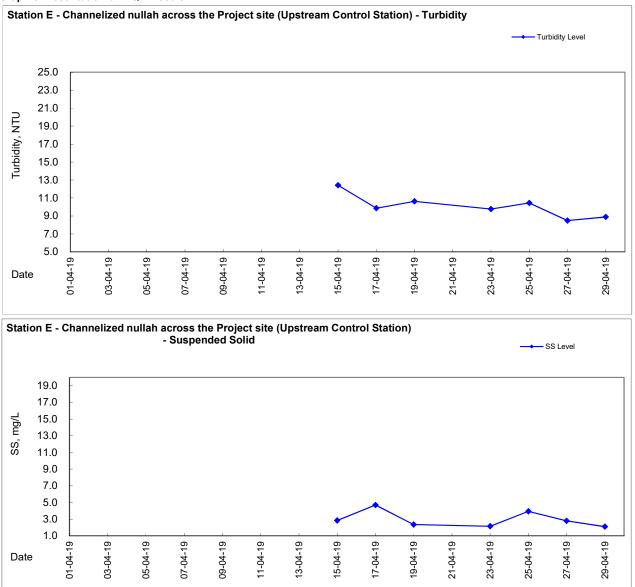
Date	Time	Weater Condition	Sampling Depth	Water Temperature		erature	рН			Salinity			DO Saturation			DO			Turbidity			Suspended Solids mg/L	
			m	Va	Value Average		Va	- Value Average		ppt Value Av		Average	Value Aver		Average	mg/L Value Ave		Average	NTU Value		Average	Value	g/L Average
01-04-19	13:45	Cloudy	Surface	20.60	20.60	20.65	7.80	7.80	- 7.8	0.32	0.32	0.33	108.0	107.3	106.4	9.66	9.61	9.5	5.56	5.47	5.5	4.8	4.6
	13:47	Cloudy		20.70	20.70	20.00	7.81	7.81		0.33	0.33	0.00	105.2	105.1		9.42	9.41		5.49	5.50		4.3	
03-04-19	10:25	Fine	Surface	21.70	21.70	21.75	7.71	7.71	7.7	0.34	0.34	0.34	102.0	102.1	101.3	8.95	8.94	8.9	5.32	5.36	5.3	4.7	4.9
	10:27			21.80	21.80		7.67	7.67		0.34	0.34		100.9	100.2		8.84	8.77		5.34	5.30		5.0	
06-04-19	16:30	Fine	Surface	24.20	24.20	24.30	7.87	7.87	- 7.8	0.35	0.35	0.35 -	90.0	89.4	88.7	7.50	7.45	7.4	3.82	3.81	3.8	2.9	3.0
	16:32			24.40	24.40		7.71	7.71		0.35	0.35		88.2	87.3		7.36	7.27		3.77	3.81		3.1	
08-04-19	10:29	Fine	Surface	24.30	24.30	24.45	7.70	7.70	7.6	0.39	0.39	0.39	93.1	94.2	91.3	7.75	7.83	7.6	3.70	3.63	3.7	2.4	2.3
	10:31			24.60	24.60		7.44	7.44		0.39	0.39		88.4	89.4		7.35	7.42		3.71	3.66		2.2	
10-04-19	12:00	Fine	Surface	25.80	25.80	- 25.60	7.55	7.55	7.6	0.32	0.32	0.32	91.9	92.4	91.8	7.57	7.61	7.6	16.74	16.15	16.3	9.1	9.6
	12:02			25.40	25.40		7.58	7.58		0.32	0.32		91.8	91.0		7.56	7.49		16.12	16.12		10.0	
12-04-19	10:50	Cloudy	Surface	22.50	22.50	22.55	8.25	8.25	8.2	0.60	0.60	0.60	105.1	103.7	102.7	9.06	8.97	8.9	12.12	12.11	12.1	19.5	18.6
	10:52			22.60	22.60		8.23	8.23		0.60	0.60		101.4	100.7		8.74	8.66		12.08	12.08		17.7	
15-04-19	11:25	Cloudy	Surface	21.40	21.40	21.45	7.56	7.56	7.5	0.50	0.50	0.54	105.1	104.4	103.2	9.27	9.21	9.1 -	14.00	13.97	14.0	9.9	10.3
	11:27			21.50	21.50		7.51	7.51		0.57	0.57		101.6	101.7		9.01	9.02		13.96	13.96		10.7	
17-04-19	10:30	Fine	Surface	23.20	23.20	23.25	7.51	7.51	7.5	0.32	0.32	0.32	99.4	99.5	99.1	8.46	8.47	8.4	8.13	8.10	8.1	19.6	13.0
	10:32			23.30	23.30		7.50	7.50		0.32	0.32		98.6	98.9		8.38	8.41		8.08	8.09		6.4	
19-04-19	10:45	Cloudy	Surface	24.20	24.20	24.15	7.53	7.53	- 7.5	0.27	0.27	0.27	97.7	97.8	97.6	8.16	8.17	8.2	12.00	11.96	12.0	14.8	- 14.9
	10:47			24.10	24.10		7.53	7.53		0.27	0.27		97.4	97.3		8.15	8.14		11.96	11.99		15.0	
23-04-19	9:15	5 Fine	Surface	25.30	25.30	25.40	8.09	8.09	8.1	0.56	0.56	0.57	100.1	99.7	99.8	8.18	8.15	8.1	4.75	4.76	4.8	5.4	5.2
	9:17			25.50	25.50		8.08	8.08		0.57	0.57		100.1	99.1		8.17	8.08		4.76	4.76		5.0	
25-04-19	10:05	Fine	Surface	25.00	25.00	25.10	8.17	8.17	8.2	1.23	1.23	1.23	101.4	100.8	100.2	8.31	8.25	8.2	3.30	3.34	3.3	4.1	3.9
	10:07			25.20	25.20		8.16	8.16		1.23	1.23		99.2	99.2		8.11	8.11		3.38	3.36		3.7	
27-04-19	9:30	Cloudy	Surface	24.20	24.20	24.25	8.14	8.14	8.1	3.29	3.29	3.29	99.4	99.3	99.2	8.17	8.16	8.1	3.72	3.73	3.7	3.0	3.1
	9:32			24.30	24.30		8.15	8.15		3.29	3.29		98.8	99.2		8.11	8.15		3.76	3.74		3.2	<u> </u>
29-04-19	14:20	Cloudy	Surface	25.90	25.90	26.00	7.23	7.23	7.2	0.30	0.30	0.32	100.1	100.2	99.6	8.10	8.10	8.1	2.38	2.39	2.4	1.2	- 1.5
	14:22			26.10	26.10		7.19	7.19		0.34	0.34		99.6	98.5		8.05	7.96	0.1	2.39	2.40		1.8	1.0

Remarks: Single underline denotes exceedance over Action Level. Double underline denotes exceedance over Limit Level.

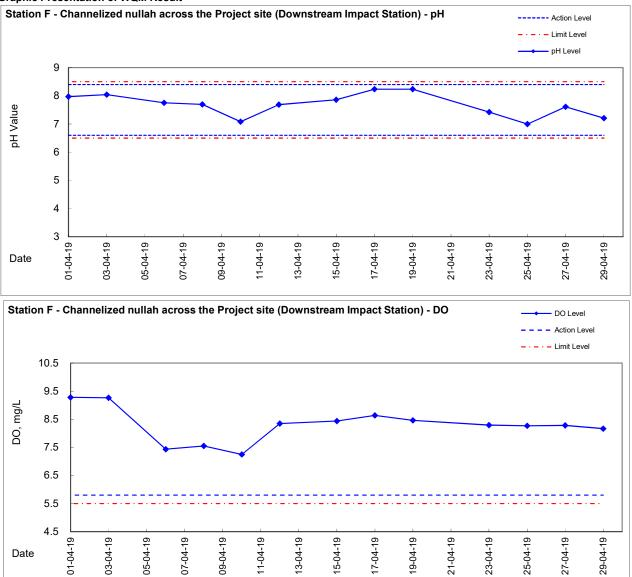




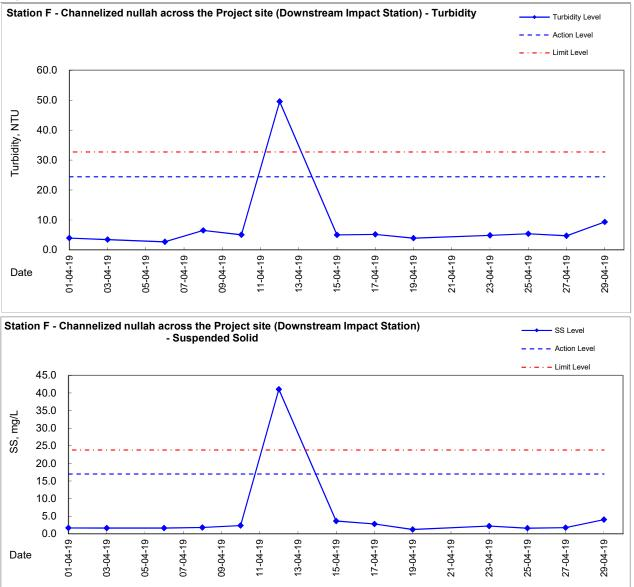




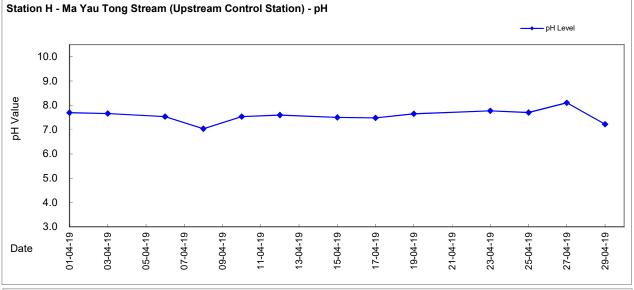


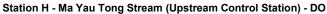


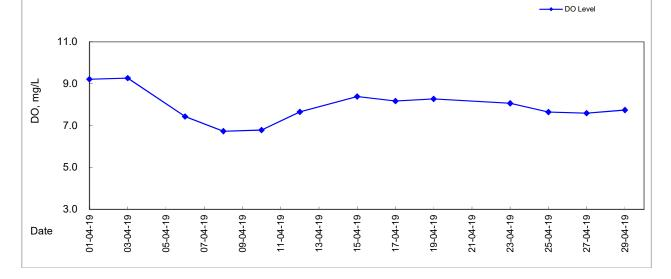




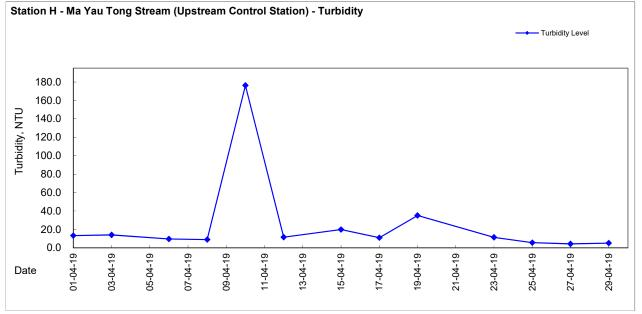


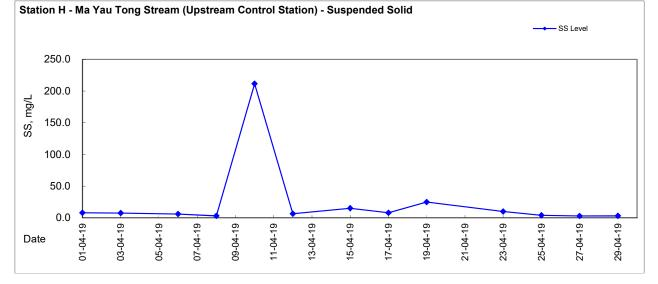




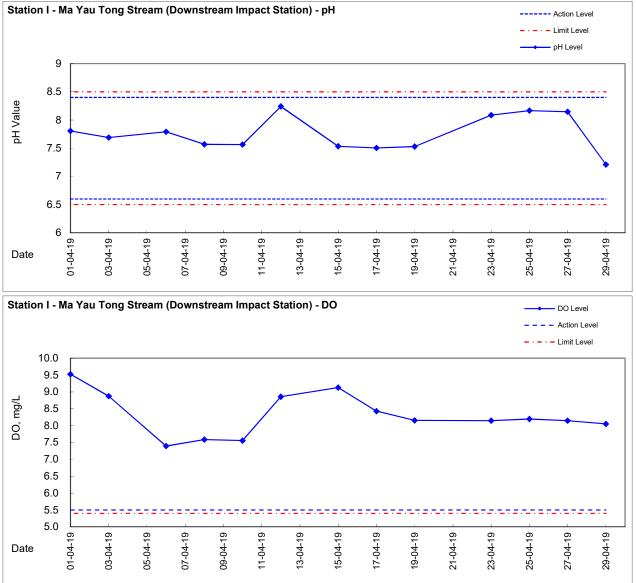




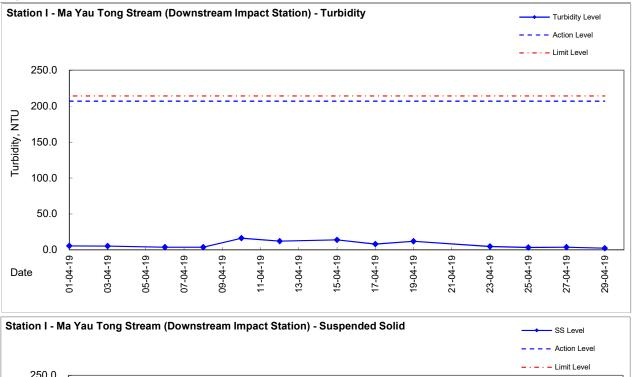


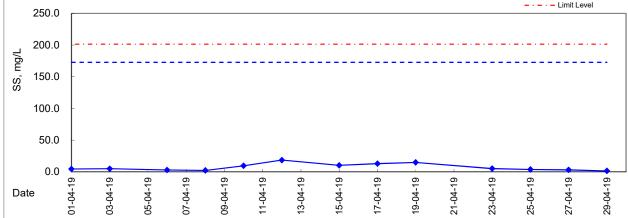














Appendix 5.5

Monthly Summary Waste Flow Table

Contract No.: NE/2017/03

Development of Anderson Road Quarry Site - Road Improvement Works and Pedestrian Connectivity Facilities Works Phase 2A

		Actual Quanti	ties of Inert C&D	Materials Generate	ed Monthly			Actual Quantities of	C&D Wastes G	enerated Monthly	
Month	Total Quantity Generated	Hard Rock and Large Broken Concrete	Reused in the Contract	Reused in other Projects	Disposed as Public Fill	Imported Fill	Metals	Paper/ cardboard packaging	Plastics (see Note 3)	Chemical Waste	Others, e.g. general refuse
	(in '000m ³)	(in '000m ³)	(in '000m ³)	(in '000m ³)	(in '000m ³)	(in '000m ³)	(in '000 kg)	(in '000kg)	(in '000kg)	(in '000kg)	(in '000m ³)
Jan	0.514	0.000	0.000	0.000	0.514	0.000	0.000	0.000	0.000	0.000	0.005
Feb	0.419	0.000	0.000	0.000	0.419	0.000	0.010	0.103	0.020	0.000	0.004
Mar	0.672	0.000	0.000	0.000	0.672	0.000	0.001	0.084	0.002	0.000	0.005
Apr	1.505	0.000	0.000	0.000	1.505	0.000	0.000	0.000	0.000	0.000	0.000
May											
Jun											
Sub-total	3.110	0.000	0.000	0.000	3.110	0.000	0.011	0.187	0.022	0.000	0.014
Jul											
Aug											
Sep											
Oct											
Nov											
Dec											
Total	3.110	0.000	0.000	0.000	3.110	0.000	0.011	0.187	0.022	0.000	0.014

Monthly Summary Waste Flow Table for <u>2019(year)</u>

Contract No.: NE/2017/03

Development of Anderson Road Quarry Site - Road Improvement Works and Pedestrian Connectivity Facilities Works Phase 2A

Forecast of Total Quantities of C&D Materials to be Generated from the Contract*										
Total Quantity Generated	Hard Rock and Large Broken Concrete	Reused in the Contract	Reused in other Projects	Disposed as Public Fill	Imported Fill	Metals	Paper/ cardboard packaging	Plastics (see Note 3)	Chemical Waste	Others, e.g. general refuse
(in '000m ³)	(in '000m ³)	(in '000m ³)	(in '000m ³)	(in '000m ³)	(in '000m ³)	(in '000 kg)	(in '000kg)	(in '000kg)	(in '000kg)	(in '000m ³)
7.000	0	0	0	7.000	0	100.000	2.000	0.300	1.000	3.500

Notes: (1) The performance targets are given in PS Clause 6.14.

(2) The waste flow table shall also include C&D materials that are specified in the Contract to be imported for use at the Site.

(3) Plastics refer to plastic bottles/containers, plastic sheets/foam from packaging material and waste will be collected by recycler for recycling

(4) Use the conversion factor, density of general refuse (1 t/m^3) and inert C&D materials (2 t/m^3) .

(5) Use the conversion factor for chemical waste (0.88 kg/L)



Appendix 6.1

Event Action Plans



Event and Action Plan for Construction Noise

EVENT		ACTION			
	ET	IEC ER	CONTRACTOR		
Action Level being exceeded	 Notify ER, IEC and Contractor; Carry out investigation; Report the results of investigation to the IEC, ER and Contractor; Discuss with the IEC and Contractor on remedial measures required; Increase monitoring frequency to check mitigation effectiveness. 	 Review the investigation results submitted by the ET; Review the proposed remedial measures by the Contractor and advise the ER accordingly; Advise the ER on the effectiveness of the proposed remedial measures. Confirm receipt of notification of failure in writing; Notify Contractor; Require Contractor to propose remedial measures for the analyzed noise problem; Ensure remedial measures are properly implemented. 	 Submit noise mitigation proposals to ET Leader / ER; Implement noise mitigation proposals. 		
Limit Level being exceeded	 Inform IEC, ER, Contractor and EPD; Repeat measurements to confirm findings; Increase monitoring frequency; Identify source and investigate the cause of exceedance; Carry out analysis of Contractor's working procedures; Discuss with the IEC, Contractor and ER on remedial measures required; Assess effectiveness of Contractor's remedial actions and keep IEC, EPD and ER informed of the results; If exceedance stops, cease additional monitoring. 	 Discuss amongst ER, ET, and Contractor on the potential remedial actions; Review Contractor's remedial actions whenever necessary to assure their effectiveness and advise the ER accordingly. Confirm receipt of notification of failure in writing; Notify Contractor; In consolidation with the IEC, agree with the Contractor on the remedial measures to be implemented; Supervise the implementation of remedial measures; If exceedance continues, consider stopping the Contractor to continue working on that portion of work which causes the exceedance until the exceedance is abated. 	 Take immediate action to avoid further exceedance; Submit proposals for remedial actions to IEC and ER within 3 working days of notification; Implement the agreed proposals; Submit further proposal if problem still not under control; Stop the relevant portion of works as instructed by the ER until the exceedance is abated. 		



Event and Action Plan for Construction Air Quality

	ACTION											
EVENT	ET	IEC	ER	CONTRACTOR								
ACTION LEVEL												
1. Exceedance for one sample	 Identify source, investigate the causes of exceedance and propose remedial measures; Inform Contractor, IEC and ER; Repeat measurement to confirm finding; Increase monitoring frequency to daily. 	 Check monitoring data submitted by ET; Check Contractor's working method; and Review and advise the ET and ER on the effectiveness of the proposed remedial measures. 	1. Notify Contractor.	 Identify source(s), investigate the causes of exceedance and propose remedial measures; Implement remedial measures; and Amend working methods agreed with the ER as appropriate 								
2. Exceedance for two or more consecutive samples	 Identify source; Inform Contractor, IEC and ER; Advise the Contractor and ER on the effectiveness of the proposed remedial measures; Repeat measurements to confirm findings; Increase monitoring frequency to daily; Discuss with IEC and Contractor on remedial actions required; If exceedance continues, arrange meeting with Contractor, IEC and ER; If exceedance stops, cease additional monitoring. 	 Check monitoring data submitted by ET; Check Contractor's working method; Discuss with ET, ER and Contractor on possible remedial measures; Advise the ET and ER on the effectiveness of the proposed remedial measures; Supervise Implementation of remedial measures. 	 Confirm receipt of notification of exceedance in writing; Notify Contractor; Ensure remedial measures properly implemented. If exceedance continues, consider what portion of the work is responsible and instruct the Contractor to stop that portion of work until the exceedance is abated. 	 Identify source and investigate the causes of exceedance; Submit proposals for remedial measures to the ER with a copy to ET and IEC within three working days of notification; Implement the agreed proposals; and Amend proposal as appropriate. 								



Event and Action Plan for Construction Air Quality (Con't)

	ACTION										
EVENT	ET	•	IEC	EF	र	CC	ONTRACTOR				
LIMIT LEVEL											
1. Exceedance for one sample	 1. 2. 3. 4. 5. 	Identify source, investigate the causes of exceedance and propose remedial measures; Inform Contractor, IEC, ER, and EPD; Repeat measurement to confirm finding; Increase monitoring frequency to daily; Assess effectiveness of Contractor's remedial actions and keep IEC, EPD and ER informed of the results.	 Check monitoring data submitted by ET; Check Contractor's working method; Discuss with ET and Contractor on possible remedial measures; Advise the ER on the effectiveness of the proposed remedial measures; Supervise implementation of remedial measures. 	1. 2. 3.	of exceedance in writing;	1. 2. 3. 4. 5.	investigate the causes of exceedance; Take immediate action to avoid further exceedance; Submit proposals for remedial measures to ER with a copy to ET and IEC within three working days of notification; Implement the agreed proposals; and				
2. Exceedance for two or more consecutive samples	1. 2. 3. 4. 5. 6. 7. 8. 9.	Notify IEC, ER, Contractor and EPD; Identify source; Repeat measurement to confirm findings; Increase monitoring frequency to daily; Carry out analysis of Contractor's working procedures to determine possible mitigation to be implemented; Arrange meeting with IEC and ER to discuss the remedial actions to be taken; Assess effectiveness of Contractor's remedial actions and keep IEC, EPD and ER informed of the results; If exceedance stops, cease additional monitoring.	 Check monitoring data submitted by the ET; Discuss amongst ER, ET, and Contractor on the potential remedial actions; Review Contractor's remedial actions whenever necessary to assure their effectiveness and advise the ER accordingly; Supervise the implementation of remedial measures. 	1. 2. 3. 4.	of exceedance in writing; In consultation with the ET and IEC, agree with the Contractor on the remedial measures to be implemented; Supervise the implementation of remedial measures; and	 1. 2. 3. 4. 5. 6. 	investigate the causes of exceedance; Take immediate action to avoid further exceedance; Submit proposals for remedial measures to the ER with a copy to the IEC and ET within three working days of notification; Implement the agreed proposals; Revise and resubmit proposals if problem still not under control; and				



Event and Action Plan for Water Quality

EVENT		ACTI	ON	
	ET	IEC	ER	CONTRACTOR
ACTION LEVEL				
Action level being exceeded by one sampling day	 Repeat in situ measurement to confirm findings; Identify reasons for noncompliance and source(s) of impact; Inform IEC and Contractor; Check monitoring data, all plant, equipment and Contractor's working methods; Discuss mitigation measures with IEC, ER and Contractor; Repeat measurement on next day of exceedance. 	 Discuss with ET, ER and Contractor on the mitigation measures; Review proposals on mitigation measures submitted by Contractor and advise the ER accordingly; Assess the effectiveness of the implemented mitigation measures. 	 Discuss with ET, IEC and Contractor on the proposed mitigation measures; Make agreement on the mitigation measures to be implemented. Supervise the implementation of remedial measures. 	 Inform the ER and confirm notification of the noncompliance in writing; Rectify unacceptable practice; Check all plant and equipment; Consider changes of working methods; Discuss with ET, ER and IEC and propose mitigation measures to IEC and ER; Implement the agreed mitigation measures.
Action level being exceeded by more than one consecutive sampling days	 Repeat in situ measurement to confirm findings; Identify reasons for noncompliance and source(s) of impact; Inform IEC and Contractor; Check monitoring data, all plant, equipment and Contractor's working methods; Discuss mitigation measures with IEC, ER and Contractor; Ensure mitigation measures are implemented; Prepare to increase the monitoring frequency to daily; Repeat measurement on next day of exceedance. 	 Discuss with ET, ER and Contractor on the mitigation measures; Review proposals on mitigation measures submitted by Contractor and advise the ER accordingly; Assess the effectiveness of the implemented mitigation measures. 	 Discuss with ET, IEC and Contractor on the proposed mitigation measures; Make agreement on the mitigation measures to be implemented; Supervise the implementation of remedial measures. 	 Inform the ER and confirm notification of the noncompliance in writing; Rectify unacceptable practice; Check all plant and equipment; Consider changes of working methods; Discuss with ET, ER and IEC and propose mitigation measures to IEC and ER within three working days; Implement the agreed mitigation measures.



Event and Action Plan for Water Quality (cont'd)

EVENT		ACT	ION	
	ET	IEC	ER	CONTRACTOR
LIMIT LEVEL				
Limit level being exceeded by one sampling day	 Repeat in situ measurement to confirm findings; Identify reasons for noncompliance and source(s) of impact; Inform IEC Contractor and EPD; Check monitoring data, all plant, equipment and Contractor's working methods; Discuss mitigation measures with IEC, ER and Contractor; Ensure mitigation measures are implemented; Increase the monitoring frequency to daily until no exceedance of Limit level. 	 Discuss with ET, ER and Contractor on the mitigation measures; Review proposals on mitigation measures submitted by Contractor and advise the ER accordingly; Assess the effectiveness of the implemented mitigation measures. 	 Discuss with IEC, ET and Contractor on the proposed mitigation measures; Request Contractor to critically review the working methods; Make agreement on the mitigation measures to be implemented; Supervise the implementation of remedial measures. 	 Inform the ER and confirm notification of the noncompliance in writing; Rectify unacceptable practice; Check all plant and equipment; Consider changes of working methods; Discuss with ET, IEC and ER and propose mitigation measures to IEC and ER within three working days; Implement the agreed mitigation measures.
Limit level being exceeded by more than one consecutive sampling days	 Repeat in situ measurement to confirm findings; Identify reasons for noncompliance and source(s) of impact; Inform IEC Contractor and EPD; Check monitoring data, all plant, equipment and Contractor's working methods; Discuss mitigation measures with IEC, ER and Contractor; Ensure mitigation measures are implemented; Increase the monitoring frequency to daily until no exceedance of Limit level for two consecutive days. 	 Discuss with ET, ER and Contractor on the mitigation measures; Review proposals on mitigation measures submitted by Contractor and advise the ER accordingly; Assess the effectiveness of the implemented mitigation measures. 	 Discuss with IEC, ET and Contractor on the proposed mitigation measures; Request Contractor to critically review the working methods; Make agreement on the mitigation measures to be implemented; Supervise the implementation of remedial measures; Consider and instruct, if necessary, the Contractor to slow down or to stop all or part of the construction activities until no exceedance of Limit level. 	 Inform the ER and confirm notification of the noncompliance in writing; Rectify unacceptable practice; Check all plant and equipment; Consider changes of working methods; Discuss with ET, IEC and ER and propose mitigation measures to IEC and ER within three working days; Implement the agreed mitigation measures; As directed by the ER, to slow down or to stop all or part of the construction activities.



Event and Action Plan for Landscape and Visual

EVENT	ACTION											
	ET	IEC	ER	CONTRACTOR								
LIMIT LEVEL												
Nonconformity on one occasion	 Identify source(s); Inform the Contractor, IEC and ER; Discuss remedial actions with IEC, ER and Contractor; Monitor remedial actions until rectification has been completed 	 Check inspection report; Check contractor's working method; Discuss with ET, ER and Contractor on possible remedial measures; Advise ER on effectiveness of proposed remedial measures; Check implementation of remedial measures 	 Confirm receipt of notification of non-conformity in writing Review and agree on the remedial measures proposed by the Contractor; Supervise implementation of remedial 	 Identify source and investigate the non- conformity Implement remedial measures Amend working methods agreed with ER as appropriate Rectify damage and undertake any necessary replacement 								
Repeated Nonconformity	 Identify source(s) Inform the Contractor, IEC and ER; Discuss inspection frequency Discuss remedial actions with IEC, ER and Contractor Monitor remedial actions until rectification has been completed; If non- conformity stops, cease additional monitoring 	 Check inspection report Check Contractor's working method Discuss with ET, ER and Contractor on possible remedial measures Advise ER on effectiveness of proposed remedial measures Supervise implementation of remedial measures 	 Notify the Contractor In consultation with the ET and IEC, agree with the Contractor on the remedial measures to be implemented Supervise implementation of remedial measures 	 Identify source and investigate the non- conformity Implement remedial measures Amend working methods agreed with ER as appropriate Rectify damage and undertake any necessary replacement. Stop relevant portion of works as determined by ER until the non- conformity is abated. 								



Appendix 6.2

Summary for Notification of Exceedance



Lam Environmental Services Limited

Ref no.	Date	Location	Parameters (Unit)	Measured	Action Level	Limit Level	Follow-up action	
X_18RIW2_011	12-Apr-19	F	Turbidity (NTU)	49.5	24.4	32.7	Possible reason:	Natural variation in water quality due to raining in the vicinity of the water quality monitoring station or suspected contribution from other construction site activities at the upper of Fei Ngo Shan Road.
			рН	7.7	6.6-8.4	6.5-8.5		
			SS (mg/L) DO(mg/l)	41.1 8.3	5.8	23.8	Action taken/ to be taken:	A repeated in-situ measurement (Turbidity = 49.50) had been conducted immeditately to confirm the exceedances. Checking with contractor for the construction activities conducted on 12 Apr 2019. Increased the monitoring frequency to daily on 13 Apr 2019, no exceedance was recorded. For suspended solid, no exceedance was recorded on 15 Apr 2019. Data sheet are attached for reference.
							Remarks/ Other Observations:	The weather condition was rainy on 12 Apr 2019. Silty water was observed at monitoring station F during water quality monitoring, meanwhile, other existing construction site at the upper of Fei Ngo Shan Road was observed at upstream. Site clearance and survey checking were commenced at RIW2 construction site area under Contract No. NE/2017/03 on the monitoring date, however, no surface runoff and no effluent discharge from construction works area into the concerned waterbody was observed during monitoring and afterward daily monitoring. In view of the above, it is considered that there were no evidence to suggest the exceedances were related to Project works at RIW2. Daily programme, site condition photos and the abstract of weather information from HKO are attached for reference.



Appendix 8.1

Complaint Log



Environmental Complaints Log


Complaint Log No.	Date of Complaint	Received From and Received By	Location of Complainant	Nature of Complaint	Outcome	Status
				-	-	



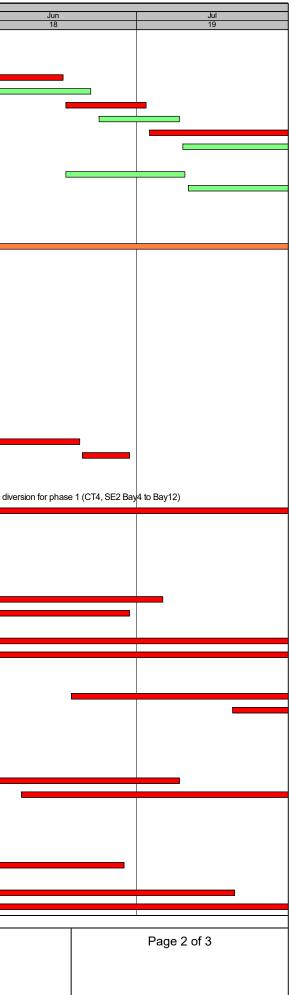
Appendix 9.1

Construction Programme of Individual Contracts

D	Activity Name	Duration	Start	Finish		Apr	2019 May
						16	17
2017/03 - ARQ PHASE 2A -	Monthly Programme Update (201904)-2 _190427	1123	09-Oct-18 A	06-Sep-22			
ad Improvement Works Lo	ocation 1 (RIW1)	327	14-Dec-18A	21-Mar-20			
nstruction Works		327	14-Dec-18A	21-Mar-20			
eliminary Works		131	15-Feb-19A	26-Jul-19			
ON10110	Trees fell, Trees protection for trees transplant at portion A	60	15-Feb-19A	18-Apr-19 A			
				•			
ON10010	Install monitoring & instrumentation at portion A	33	21-Feb-19A	07-May-19	_		
ON10240	Trees transplant at portion A	48	23-Apr-19	20-Jun-19			
ON110610	Preparation works & erect working platform for non-destructive test for the Lee	60	23-Apr-19	05-Jul-19			
ON11080	Non-destructive test for the Lee On Road Flyover	18	06-Jul-19	26-Jul-19			
ope Works and Retaining V	Wall RWC2 Works	97	21-Jan-19A	31-Jul-19			
orkfront 1 (RWC2 CH452 to CH270)		48	20-May-19	16-Jul-19			
CON10120	Form haul road (RWC2 CH452 to CH270)	48	20-May-19	16-Jul-19			
orkfront 2 (RWC2 CH98 to CH-9)	·	97	21-Jan-19A	31-Jul-19			
CON10090	Erect hoarding (RWC2 CH98 to CH-9)	24	21-Jan-19A	03-Apr-19A			
CON10100	Form haul road (RWC2 CH98 to CH-9)	48	21-May-19	17-Jul-19			
oundation Works (RWC2 CH98 to CH-		12	18-Jul-19	31-Jul-19			
CON10150	Hack-off existing road surface (RWC2 CH98 to CH-9)	12	18-Jul-19	31-Jul-19			
orkfront 3 (RWC2 CH270 to CH98)		97	21-Jan-19A	31-Jul-19			
ON10070	Erect hoarding (RWC2 CH270 to CH98)	24	21-Jan-19A	03-Apr-19A			
CON10080	Form haul road (RWC2 CH270 to CH98)	48	21-May-19	17-Jul-19			
oundation Works (RWC2 CH270 to CH	H98)	12	18-Jul-19	31-Jul-19			
CON10140	Hack-off existing road surface (RWC2 CH270 to CH98)	12	18-Jul-19	31-Jul-19			
ise Barrier Works		294	14-Dec-18 A	21-Mar-20			
orks in Slip Road 2		294	14-Dec-18 A	21-Mar-20			
CON101320	Superviser verviewing wood design on elin wood 2						
	Supervisor reviewing road design on slip road 2	132	14-Dec-18A	20-May-19	_		
CON10190	Formation works, utilities works, drainage works & road works on revised slip ro	252	21-May-19	21-Mar-20	_		
CON101940	Formation works for slip road 2 stage 1	18	21-May-19	11-Jun-19			
CON101330	New slip road alignment notification to town-gas company	18	21-May-19	11-Jun-19			
CON101950	Utilities works, drainage works for slip road 2_stage 1	18	04-Jun-19	25-Jun-19			
CON101340	New town-gas-main planning works (by town-gas company, 8wk request by to	48	12-Jun-19	07-Aug-19			
CON101960	Road works for slip road 2 _stage 1	18	19-Jun-19	10-Jul-19			
CON101970	Formation works for slip road 2 stage 2	18	11-Jul-19	31-Jul-19	_		
CON101980	ELS works for trench for new town-gas-main on slip road 2 stage 2	18	18-Jul-19	07-Aug-19			
BW (CT5-PC1 ~ CT5-PC3)		140	06-Apr-19A	25-Sep-19			
CON10570	Site formation works & form haul road (CT5)	60	06-Apr-19A	21-Jun-19			
			•		_		
CON10620	Install sheet piles (CT5-PC1 ~ CT5-PC3)	42	23-Apr-19	13-Jun-19			
CON10630	Excavate & install lateral support (CT5-PC1 ~ CT5-PC3)	42	23-Apr-19	13-Jun-19	_		
CON10590	Pre-drill & construct socket H-pile works (CT5-PC1 ~ CT5-PC3) (12nos, 6d/no	72	03-Jul-19	25-Sep-19			
BW (FE1-PC3b ~ FE1-PC8b)		95	23-Apr-19	15-Aug-19			
CON10460	Install sheet piles (940m 5m/d, 4 teams)	48	23-Apr-19	20-Jun-19			
CON10480	Excavate & install lateral support (9500m3, 100m3/d, 1 team)	95	23-Apr-19	15-Aug-19			
3W (CT6-PC1 ~ CT6-PC3)		43	23-Apr-19	14-Jun-19			
CON10410	Excavate & install lateral support (8500m3, 200m3/d, 1 team)	43	23-Apr-19	14-Jun-19			
CON10390	Install sheet piles (CT6-PC1 ~ CT6-PC3)	42	23-Apr-19	13-Jun-19	1		i
3W (FE1-PC1a ~ FE1-PC4a)		42	23-Apr-19	13-Jun-19			
ON10640	Install sheet piles (FE1-PC1a ~ FE1-PC4a)	42	23-Apr-19	13-Jun-19			:
:ON10660	Excavate & install lateral support (FE1-PC4a)	42	23-Apr-19	13-Jun-19	-		
			· · · · · · · · · · · · · · · · · · ·				
3W (FE1-PC5a ~ FE1-PC8a)		60	23-Apr-19	05-Jul-19		I	
ON10730	Site formation works & form haul road (FE1)	60	23-Apr-19	05-Jul-19	4		
ON10830	Install sheet piles (FE1-PC5a ~ FE1-PC7a)	42	23-Apr-19	13-Jun-19			
CON10850	Excavate & install lateral support (FE1-PC5a ~ FE1-PC7a)	42	23-Apr-19	13-Jun-19			
3W (FE1-PC1b ~ FE1-PC2b)		42	23-Apr-19	13-Jun-19			
CON10790	Install sheet piles (FE1-PC1b ~ FE1-PC3b)	42	23-Apr-19	13-Jun-19			
CON10810	Excavate & install lateral support (FE1-PC1b ~ FE1-PC3b)	42	23-Apr-19	13-Jun-19	1		
orks in Subway KS27		114	31-May-19	16-Oct-19			
ON101910	Site clearance at KS27	90	31-May-19	16-Sep-19			
ON101910 ON101920	ELS works at KS27	90	29-Jun-19	16-Oct-19	-		
d Improvement Works Lo		1123	09-Oct-18A	06-Sep-22			
nstruction Works in Slope	C3 (Portion B)	147	21-Mar-19A	18-Sep-19			
eliminary Works		102	21-Mar-19A	26-Jul-19			
ite Set-up Works		102	21-Mar-19 A	26-Jul-19			
CON20043	Decision making on transplant Aquilaria Sinensis at portion B	21	21-Mar-19A	29-Apr-19			
		72		26-Jul-19			
CON20044	PMI #23 & EWN #30 Transplant Aquilaria Sinensis at portion B	12	30-Apr-19	20-Jul-19			1
Summary					oad Quarry Site - Inve		
							ctivity Facilities Works Phase 2
Actual Work 🔶	Milestone	nderson F	<u>koad Quarry S</u>	te Road - Impr	<u>ovement</u> works & Pea	estrian conne	clivity i demities works i nase za



	Activity Name	Duration	Start	Finish	Apr 16	2019 May
ope Works at Portion B		145	23-Mar-19A	18-Sep-19	0	17
rth Works		145	23-Mar-19 A	18-Sep-19		
Haul Road & Soil Nail Works		145	23-Mar-19A	18-Sep-19		
CON20150	Form haul road @P4 to P3	66	23-Mar-19 A	17-Jun-19		
CON201510	Form haul road @P1	36	10-May-19	22-Jun-19	-	
CON20180	Moblization & setup for soil nails works @P3	12	18-Jun-19	02-Jul-19	_	
CON202030	Moblization & setup for soil nails works @P1	12	24-Jun-19	08-Jul-19	-	
CON20200	Drill & install soil nails (P3a, 55nos 8m dp, 3d/no, 3 team)	66	03-Jul-19	18-Sep-19	_	
CON202040	Drill & install soil nails (P1, 55nos 8m dp, 3d/no, 3 team)	60	09-Jul-19	17-Sep-19		
Cut Slope & Fill Slope Works		78	18-Jun-19	18-Sep-19		
CON20510	Install sheet pile to RW bay 9 to bay 13	18	18-Jun-19	09-Jul-19		
CON20530	ELS to RW bay 9 to bay 13 formation	60	10-Jul-19	18-Sep-19	-	
		1123	09-Oct-18 A	06-Sep-22		
onstruction Noise Semi-Enc	siosure SE2 (Portion C)					
Preliminary Works		1012	06-Mar-19A	06-Sep-22		
Site Set-up Works		1012	06-Mar-19 A	06-Sep-22		
CON20051	Trees preservation duration works period at portion C	1012	06-Mar-19A	06-Sep-22		
onstruction Works		227	09-Oct-18A	29-Jul-19		
Road Works		211	09-Oct-18 A	29-Jun-19		
CON20030	Notification of District Welcome Signboard relocation	106	09-Oct-18A	09-May-19		
CON201110	Relocation of existing traffic signal lighting (by EMSD's contractor)	116	15-Nov-18 A	06-Apr-19A		
CON201120	Relocation of existing HyD lighting (by CLPE's contractor)	126	15-Nov-18 A	09-May-19		
gd	sdvfdef	9	15-Nov-18A	31-May-19		
CON201150	Remove existing central median - stage 2	35	11-Mar-19A	20-May-19		_
CON201170	Remove existing central median - stage 3	25	25-Mar-19A	31-May-19		г
CON20100	Site clearance for new location of District Welcome Signboard	12	10-May-19	24-May-19		
CON20120	Construct haul road near junction at clear water bay road	12	10-May-19	24-May-19	-	
CON201140	Install temporary lighting - stage 1	6	10-May-19	17-May-19	-	
CON201160	Install temporary lighting - stage 2	6	21-May-19	27-May-19	-	
CON201010		10		05-Jun-19		
	Construct footing of District Welcome Signboard at new location		25-May-19			
CON201020	District Welcome Signboard relocation	12	06-Jun-19	20-Jun-19		
CON201030 Noise Semi-Enclosure Sub-structure W	Make good works for District Welcome Signboard relocation	8	21-Jun-19	29-Jun-19		
		48	01-Jun-19	29-Jul-19		
Phase 1 (CT4, SE2 Bay4 to Bay12)		48	01-Jun-19	29-Jul-19		
CON20130	Traffic diversion for phase 1 (CT4, SE2 Bay4 to Bay12)	0	01-Jun-19			
CON20140	Site formation works (CT4, SE2 Bay4 to Bay12; L=110m)	48	01-Jun-19	29-Jul-19		
oad Improvement Works Lo	ocation 3 (RIW3)	485	30-Nov-18 A	13-Aug-20		
onstruction Works		485	30-Nov-18 A	13-Aug-20		
Vorks in Slope D1		443	12-Feb-19A	13-Aug-20		
Preparation Works		113	12-Feb-19A	05-Jul-19		
CON30010	Trees felling (Slope D1)	90	12-Feb-19A	18-Apr-19 A		
CON30012	Install monitoring & instrumentation (Slope D1)	60	23-Apr-19	05-Jul-19		
CON30011	Form haul road (Slope D1 Access road A)	54	25-Apr-19	29-Jun-19	-	
Slope Works (Slope D1)		360	30-May-19	13-Aug-20		
CON30160	Cut slope works & form haul road B	72	30-May-19	23-Aug-19	-	
CON30160 CON30060	Slope works at slope D1 (stage 1)	360	30-May-19 30-May-19	23-Aug-19 13-Aug-20		
CON30060 Construction of Retaining Wall RWD1	סיטיף איטויגא מג אוטיף שיד (אנאטיר)		-	-		
Foundation Works (RWD1)		192	19-Jun-19	08-Feb-20		
		192	19-Jun-19	08-Feb-20		
CON30190	Pre-drill & construct socket H-pile works at RWD1 (144nos, 6d/no, 4 teams)	192	19-Jun-19	08-Feb-20	_	
CON30200	Pre-drill & construct bored pile (CH94~CH130, 5nos, 20d/no, team 1)	100	18-Jul-19	14-Nov-19		
Vorks in Slope D2		176	23-Jan-19A	24-Sep-19		
Construction of Retaining Wall RWD2		176	23-Jan-19 A	24-Sep-19		
CON30020	Trees felling (slope D2)	30	23-Jan-19A	23-Mar-19 A		
CON300210	Site clearance works (slope D2)	60	02-Mar-19A	24-Apr-19		•
CON30022	Install monitoring & instrumentation (Slope D2)	60	25-Apr-19	08-Jul-19		
CON30080	Install sheet pile, support & slope works at slope D2 (L=75m)	90	10-Jun-19	24-Sep-19		
Vorks in Slope D3		444	30-Nov-18 A	24-Jun-20		
Slope Works (Slope D3)		444	30-Nov-18 A	24-Jun-20		
CON300110	Relocation of existing traffic signal lighting (by EMSD's contractor) (RIW3)	97	30-Nov-18 A	29-Mar-19A		
CON300120	Relocation of existing HyD lighting (by CLPE's contractor) (RIW3)	135	11-Dec-18 A	30-May-19		
CON30028	Trees felling (Slope D3, CH0 to CH115)	60	29-Mar-19 A	28-Jun-19		
	Install safety fencing, from haul road & hoarding (CH0 to CH115)	18				
	Install safety rencing, from naul road & noarding (CH0 to CH115) Install monitoring & instrumentation (Slope D3)		30-Mar-19A	06-May-19		
CON30030		60	07-May-19	18-Jul-19		
	Cut slope works (CH0 to CH115) (L=115m, 14000m3, 44m3/d)	318	31-May-19	24-Jun-20		



	Activity Name	Duration	Start	Finish	Apr		2019 May
					16		17
edestrian Connectivity Fac	cility (PC-E8)	394	14-Jan-19A	05-Jun-20			
onstruction Works		394	14-Jan-19 A	05-Jun-20			
Preparation Works		394	14-Jan-19A	05-Jun-20			
Trees Works		386	15-Feb-19A	05-Jun-20			
CON40080	Trees felling works & trees protection works	52	15-Feb-19A	01-Apr-19A			
CON400810	Trees preservation duration works period at portion G	347	01-Apr-19A	05-Jun-20	-		
Hoarding Works & Site Set-up		131	14-Jan-19A	17-Jul-19			
CON400710	Hoarding boundary of football court discussion with supervisor / LCSD	42	14-Jan-19A	10-Apr-19A			
CON401520	Supervisor review footing E8-F3 design	42	18-Mar-19A	10-Apr-19A			
CON400720	Erect hoarding & safety fencing (at football pitch)	17	11-Apr-19 A	04-May-19			
CON40150	Form haul road (from Hiu Yuk Path site access to PC E8-F4)	60	06-May-19	17-Jul-19			
Earth Works		165	22-Mar-19 A	12-Oct-19			
CON40040	Install monitoring & instrumentation (PC-E8)	24	22-Mar-19 A	29-Apr-19			
CON40130	ELS to E8-F9 & E8-F1 (approx 565m3, @80m3/d + 2wk for ELS)	19	28-Mar-19A	11-May-19			
CON40180	ELS to E8-F2 (approx 225m3, @80m3/d + 2wk for ELS)	15	14-May-19	30-May-19	-		
CON40190	ELS to E8-F3 (approx 200m3, @80m3/d + 2wk for ELS)	15	31-May-19	18-Jun-19	-		
			,		_		
CON40140	Construct soldier pile wall to E8-ABT	52	04-Jun-19	05-Aug-19			
CON40170	ELS to E8-F4 (approx 1783m3, @25m3/d)	72	18-Jul-19	12-Oct-19			
Footing Construction		54	14-May-19	17-Jul-19			
CON40210	Construct footing E8-F9 & E8-F1 (85m3) & backfilling	30	14-May-19	18-Jun-19	ר ∣		
CON40220	Construct footing E8-F2 (38m3) & backfilling	18	31-May-19	21-Jun-19	╡ │ ┃		
CON40230	Construct footing E8-F3 (65m3) & backfilling	24	19-Jun-19	17-Jul-19	-		
Pier Construction		93	22-Jun-19	12-Oct-19			
CON40240	Construct pier E8-P1 (2 pour)	42	22-Jun-19	10-Aug-19			
CON40250	Construct pier E8-P2 (3 pour)	72	18-Jul-19	12-Oct-19			
E&M Works		156	25-Mar-19 A	03-Oct-19			
CON41250	Application for power supply & energization (PC-E8)	156	25-Mar-19 A	03-Oct-19			
Pedestrian Connectivity Fac	cility (PC-F11)	864	15-Nov-18 A	27-Nov-21			
Construction Works		864	15-Nov-18 A	27-Nov-21			
Preliminary Works		856	08-Jan-19A	27-Nov-21			
CON40731	Trees preservation duration works period at portion E	856	08-Jan-19 A	27-Nov-21			
Foundation Works		317	15-Nov-18 A	09-Jan-20			
CON40750	Pre-drill & construct socket H-pile works for E11-PC1 to E11-PC5 (89nos, 6d/n	317	15-Nov-18 A	09-Jan-20			
Sub-structure Works		96	13-Jun-19	05-Oct-19			
CON40790	ELS & construct sub-structure for E11-PC1	96	13-Jun-19	05-Oct-19			
Bus-Bus Interchange Publi	ic Toilet	188	29-Dec-18 A	19-Aug-19			
CON40740	Construct Public Toilet	188	29-Dec-18 A	19-Aug-19			
CON41270	Application for power supply & energization (BBI Toilet)	90	29-Jan-19 A	25-May-19			
edestrian Connectivity Fac	cility System A (SYA)	198	21-Jan-19A	21-Sep-19			
		100	21-Jan-19A				
Construction Works		198		21-Sep-19			
Preliminary Works		48	21-Jan-19A	02-Apr-19A			
CON50034	Revise hoarding boundary & erect revised boundary hoarding	48	21-Jan-19A	02-Apr-19A			
Sub-structure Works		195	24-Jan-19A	21-Sep-19			
CON500420	Excavate & install support at SYA-F1 (+144 to +130.5mPD, 2321m3, 40m3/d +	84	24-Jan-19A	22-May-19			
CON500510	Construct footing SYA-F1 (+130.5 ~ +134mPD)	42	23-May-19	12-Jul-19	-		
CON500520	Construct footing SYA-F1 (+134.5 + 134mPD)	66	06-Jul-19	21-Sep-19	-1		
				-			
edestrian Connectivity Fac	CIIITY System B (SYB)	225	11-Mar-19 A	21-Jan-20			
Construction Works		225	11-Mar-19A	21-Jan-20			
Preliminary Works		78	11-Mar-19A	26-Jul-19			
CON502010	Relocation of existing utilities (by C1 Contractor)	45	11-Mar-19A	07-May-19			
CON502030	Waiting an approval for construct run-in-out along existing roundabout at On S	37	11-Mar-19A	26-Apr-19			
		37		· · · · · · · · · · · · · · · · · · ·			
CON502040	LCSD confirm remove existing vegetation along existing footpath at On Sau R		11-Mar-19A	26-Apr-19	_		
CON502050	Construct run-in-out along existing roundabout	12	27-Apr-19	11-May-19			
CON50188	Install monitoring & instrumentation (PC-SYB)	24	08-May-19	05-Jun-19			
CON502020	Relocation of existing hoarding (by C1 Contractor)	12	08-May-19	22-May-19			
CON50220	Form haul road (at upper portion: PC-A1 to PC8)	54	23-May-19	26-Jul-19			
Foundation Works		209	26-Mar-19 A	21-Jan-20			
CON502510	Pre-drill works at SYB-PC3	7	26-Mar-19A	02-Apr-19A	┑╺━━┶┓		
CON502510		12			-		
	Moblisation of socketted H pile works to SYB-PC3 Pre-drill & construct socket H-pile works at SYB-PC3 (63nos, 6d/no, 2 teams)	12	14-May-19	27-May-19			
CON50270		190	06-Jun-19	21-Jan-20		1	

Actual Work

Milestone

Remaining Work

NE/2017/03 Development of Anderson Road Quarry Site - Investigation Design & Construction Development of Anderson Road Quarry Site Road - Improvement Works & Pedestrian Connectivity Facilities Works Phase 2A 3-Month Rolling Programme

